# PRELIMINARY CULTURAL RESOURCES SURVEY

# ASHLAND & CHERRYLAND DISTRICTS

SAN LORENZO
ALAMEDA COUNTY
CALIFORNIA

APRIL 30, 1998

•	
	de constitue de

# TABLE OF CONTENTS

Project Description	1
Purpose	1
Research and Field Methods	2
Findings and Conclusions	3
Historical Overview	4
Recommendations	8
Bibliography	9
Appendices Project Location Field Survey Form Survey Summary Chart The National Register Criteria for Evaluation (Code of Federal Regulations, Title 36, Par reprinted in National Register Bulletin 15 Basin Research Report Historical Maps	t 60)

Vaporance control of the control of	
	A Committee of the Comm
	Charles and a second second second second
Description of the second seco	
	The state of the s
7 · · · · · · · · · · · · · · · · · · ·	· · · · · · · · · · · · · · · · · · ·
	********************
	Salar and Commence of the second
	and a second of the second of the second
· ·	A CONTRACTOR OF THE PARTY OF TH
	the distribution of the party

# PRELIMINARY CULTURAL RESOURCES SURVEY ASHLAND & CHERRYLAND DISTRICTS SAN LORENZO, CALIFORNIA

SUMMARY REPORT April 30, 1998

## PROJECT DESCRIPTION

This report presents findings of a preliminary, "windshield," identification and evaluation of potential historically and architecturally significant resources in the project area, an irregularly shaped portion of unincorporated land in San Lorenzo, Alameda County, California, bounded by 150th Avenue on the north, Foothill Blvd. and Route I-580 on the east, Hesperian and the Southern Pacific Railroad tracks on the west and Hayward city limits on the south. (see project location map in appendix). The area includes what is commonly known as the Ashland and Cherryland communities.

Under a contract with the Alameda County Planning Department and the Redevelopment Agency of the City of San Leandro, a windshield survey was conducted between September 1997 and March 1998 by Siegel & Strain Architects. As part of the contract a prehistoric and historic site record and literature search was conducted by Basin Research Associates.

#### **PURPOSE**

The purpose of the record search and windshield survey was to begin to identify significant properties and cultural resources within the area that are listed, or appear eligible for inclusion in the California Register of Historic Resources (CRHR). The most common measure of eligibility to the CRHR is eligibility to the National Register of Historic Places (NRHP). In this survey we used the widely known and accepted NRHP criteria.

To be eligible for the National Register of Historic Places a resource: (1) is at least 50 years old; (2) retains integrity of location, design, setting, materials, workmanship, feeling, and association; and, (3) has one or all of the following characteristics; (Criterion A) " is associated with events that have made a significant contribution to the broad patterns of our history"; (Criterion B) " is associated with the lives of persons significant in our past"; (Criterion C) " embodies the distinctive characteristics of a type, period, or method of construction, or that represent the work of a master, or possesses high artistic values, or represents a significant and distinguishable entity whose components may lack individual distinction"; or, (Criterion D) "has yielded, or may be likely to yield, information important in prehistory or history." (36 CFR 60.4, see appendix).

A windshield survey is conducted from the street and is primarily a visual assessment that can only identify those properties that appear eligible for the NRHP under Criterion C

(above). To identify resources eligible under criteria A, B or D (archaeological resources) will require substantial archival research which is beyond the scope of this contract. This preliminary, "augmented windshield", survey should be considered an initial step toward an eventual comprehensive cultural resource survey of the area. The hope is that this preliminary survey will inform the future comprehensive survey and will serve as an interim planning tool for the Alameda County Planning Department to identify possible negative impacts on potentially significant buildings, landscape features, neighborhoods, and archaeological resources.

### RESEARCH AND FIELD METHODS

Preparation for the field survey began by gathering historic maps of the area illustrating the development patterns over time. The maps ranged chronologically from 1874 to 1980. They are identified in the Bibliography and a representative sample appear in the appendix of this report. Prior to commencing the windshield survey, a prehistoric and historic site records search was performed by Basin Research Associates. Previous evaluations of historic properties within the study area by Caltrans (1981) were incorporated into the survey data.

During the field survey approximately 250 buildings and some streetscapes were photographed and field notes taken on survey forms (see sample form in appendix). The survey form identifies the address, building type and, where appropriate, architectural style, estimated date of construction, major character defining features, construction materials, general condition, degree of integrity and a preliminary evaluation of potential eligibility for the NRHP. The form also includes site information such as secondary structures and consistency of setbacks in a neighborhood. A black and white photo of each property is stapled to the survey form. Photos are labeled on the back and referenced to proof sheets, photo logs, and negatives submitted to the county.

Ideally a windshield survey would begin with a list of all properties in the area, their addresses, assessor's parcel numbers (APNs), date of construction, and other pertinent information. We did not have this information for the area prior to commencing the survey, but designed the survey form and summary chart so this data can be added in the future by local volunteers or Alameda County Planning Department summer interns.

The windshield survey was conducted between September, 1997 and March, 1998 by Siegel & Strain Architects, with input from Jay Claiborne, contract planner with the Alameda County Planning Department. The survey team drove the study area using historic maps for field reference. Photos were taken along with field notes and a preliminary evaluation was made for properties that appear potentially eligible for the NRHP or appear to contribute to the historic character of the area. The potential existence of historic districts, or significant clustering of historic resources was also examined during the survey.

In general, properties that were more than 50 years of age but clearly lacked integrity, that is had been substantially altered, were not surveyed. Outbuildings and secondary structures including agricultural buildings, significant landscape elements, or streetscapes were noted on the survey forms and appear in the comments column of the summary chart.

The summary chart, which appears in the appendix of this report, is designed as a quick reference. (For more complete information about a property refer to individual survey forms submitted to the county). An electronic copy (Macintosh Microsoft Word) of the summary chart has been submitted to the Alameda County Planning Department so that the data can be easily searched and updated as more information is gathered. The chart 1) gives the address of a property. If an address was not posted an approximate address was assigned and asterisked for future verification or correction. 2) A field was created for Assessor's Parcel Numbers (APNs) to be supplied later by the County. 3) An estimated date of construction was given. These dates are educated guesses based on stylistic evidence and historic maps. Many of these dates could be refined by archival research. 4) Properties previously evaluated were noted and the surveying agency and date stated. 5) A field labeled "Type" identifies the building type and, where appropriate, architectural style. 6) If the property lies within the boundaries of one of the historic neighborhoods: Four Corners, Ashland, or Haywards Park Homestead, or in the area that was historically Meek's orchards, it is noted. 7) A preliminary evaluation of potential eligibility to the NRHP appears in the seventh column of the chart. The letters N, P, or Y designate: (N) No a property does not appear eligible, (P) the property may Possibly be eligible, or (Y) Yes, the property appears eligible. If a property fell between two designations it was assigned the rating N/P, or P/Y. A final column labeled "Comment" includes miscellaneous information about a property such as the presence of secondary agricultural structures, or alterations.

## FINDINGS AND CONCLUSIONS

The record search conducted by Basin Research Associates revealed the following information: 1) One prehistoric archaeological site CA-Ala-6, identified as a former Native American village site, has been recorded within the study area along San Lorenzo Creek near the Southern Pacific Railroad (formerly Central Pacific Railroad) tracks. 2) The San Leandro Indian Adobe Rancheria, an adobe house dating to 1837, was located "on top of the small hill 200 feet west of Foothill Boulevard between 155th and 159th Streets, within the study area. Although no visible evidence of either site remains the probability of below ground archeological resources is high. 3) The Meek Mansion and Carriage House is the only property within the area that is listed on the National Register. The surrounding Meek Estate/Park is a California State Point of Historical Interest. 4) San Lorenzo Pioneer Cemetery is also a California State Point of Historical Interest. 5) A large laurel or bay tree at 9 Lewelling Blvd. has been determined "eligible for local listing only". 6) The San Lorenzo Camp site on Mattox Road and San Lorenzo Creek has not yet been evaluated but may be archaeologically sensitive.

Further historical research is required to identify properties that are eligible for listing on the NRHP. This amount of historic research is beyond the scope of this contract. It should also be noted that The Hayward Area Historical Society museum and archives were closed during this contract while their building underwent seismic rehabilitation.

Only fragments of the area's rich agricultural past remain. There are a significant number of tankhouses and small agricultural building located behind houses. Many of these outbuildings have been converted to residential use. Rodger's farm at 15900 Mission Blvd.

is the most complete extant agricultural cluster within the survey area, although the site is now tightly surrounded by the freeway and post World War II commercial and residential development. The property is slated for demolition. The Meek property on Hampton Road is now a park and retains little reference to its original agricultural setting although a recently planted small cherry orchard will remedy this somewhat. A few greenhouses remain in Ashland where there were many through the 1960s. The area of Haywards Park Homestead retains much of its original character with houses on large lots sited close to the street and large vegetable gardens through the middle of the block.

There are significant clusters of pre 1900 houses in the Four Corners, Ashland, and Haywards Park Homestead neighborhoods. One church remains from that era in the Four Corners area adjacent to the Pioneer Cemetery. Holy Ghost Association Hall on Kent Avenue in Ashland also dates from that period. The 19th century church on Birch Street at Haywards Park Homestead was moved there in 1948 from a downtown Hayward site. Commercial and industrial buildings existed throughout the study during the late 19th and early 20th centuries, however if any remain from that era they have been significantly altered. Cohesive neighborhoods of 1920s bungalows are found throughout Cherryland. Residences include both large and modest single family homes as well as small scale developments for rental and worker housing.

### HISTORICAL OVERVIEW

#### Pre Colonial Period

The study area is located within the territory of the Chochenyo tribelet of the Costanoan Indians (also known as the Ohlone). Their settlement lisyan was located south of San Lorenzo Creek, possibly within the study area. The exact location is not known, but it may be linked to CA-Ala-6, a Native American village site known to be within the study area along San Lorenzo Creek near the Southern Pacific Railroad (formerly Central Pacific Railroad) tracks.

#### Mission Period

The study area was very likely crossed by the Pedro Fages expedition for Spain in 1772 and certainly by the Juan Bautista de Anza expedition in 1775-76. During the Spanish Period the area was open grazing land of the Mission San Jose, established in 1797 in Fremont. El Camino Real del Norte, the major north-south road of the Mission Period, followed roughly de Anza's trail, very nearly the same route as today's East 14th Street/Mission Boulevard.

An adobe house, the San Leandro Indian Adobe Rancheria, dating to 1837, was built in the study area by an administrator of Mission San Jose, Jose de Jesus Vallejo. The house was located "on top of the small hill 200 feet west of Foothill Boulevard between 155th and 159th Streets".

#### Rancho Period

In 1821 Mexico declared its independence from Spain and took possession of California. The missions were secularized and their huge land holdings were divided into large Ranchos granted to military men as a reward for service. San Lorenzo Creek formed the border between two large ranchos: Rancho San Leandro, granted to Don Jose Joaquin Estudillo in 1842, on the north and the Rancho San Lorenzo of Francisco Soto (brother in law of Guillermo Castro) on the south. During this period the study area remained open grazing land for cattle with some grain cultivation: wheat for flour, oats for hay, and barley for livestock feed.

#### American Period

California became a United States territory in 1846 after the Mexican-American War and was granted statehood in 1850. The discovery of gold in 1849 in the foothills of the Sierra led to a sudden population explosion and demand for food which led to the establishment of large grain growing farms as well as fruit and vegetable farms around San Francisco Bay. In 1851 a group of anglos squatted along the fertile banks of San Lorenzo Creek. The settlement named "Squattersville" developed on the northern side of the creek in the Four Corners area. The squatters began growing crops and as early as 1853 grain, fruit, and vegetables were shipped from Robert's Landing at the mouth of San Lorenzo Creek to markets in San Francisco. The San Lorenzo Post Office opened in 1854 in the Four Corners area on what is today Lewelling Boulevard.

Two of the early settlers, John Lewelling and William Meek brought some of the first fruit trees to the area and established large nurseries and orchards. They had extensive land holdings within the study area and built large residences here ca. 1870, Meek on the south side of San Lorenzo Creek and Lewelling on the north. The Meek mansion still stands on Hampton Road. In 1864 the San Lorenzo Pioneer cemetery, still extant in the Four Corners area, was established on land belonging to Meek and Lewelling. Interment records of the cemetery attest to the cultural mix of a largely immigrant population which has continued through the present.

#### Railroad

By 1865 the "San Francisco, Alameda, and Haywards Railroad" ran through the Meek orchards. This railroad was absorbed in 1869 by the transcontinental Central Pacific Railroad, with San Lorenzo Station located just north of the Pioneer Cemetery. The South Pacific Coast Railroad (1878) ran along the east shore of the bay. By 1910 a third transcontinental railroad, the Western Pacific, would run through the study area parallel and east of the Central Pacific Railroad. Beginning in 1885 refrigerated railroad cars moved perishable fruit grown in the area to markets across the country. This fueled a boom in local fruit production that continued for decades.

#### Interurban Railroad

During the 1880s and 1890s interurban rail transportation improved. Construction of the "Oakland, San Leandro, and Hayward Electric Railway" began in 1891. By 1892, 14.3 miles of track ran along the County Road (today's East 14th Street / Mission Boulevard)

between Hayward and Oakland. Cars ran every half hour from 5 a.m. until midnight daily. Side-feeder lines ran from Ashland Junction (near 150th St. and Mission Boulevard) along Telegraph (today's Hesperian Boulevard) and along Ashland Avenue to Lewelling Boulevard. Farmlands and orchards were subdivided into town lots of about one acre each. New communities including Ashland and Haywards Park Homestead developed along the line.

San Lorenzo Grove, an eight acre natural park, entered on 2nd St. (today's Tracy St.) in the Four Corners area, became a popular destination for day trips. The park, owned by the electric car line company, included a dance pavilion, picnic grounds, playing fields, concession area and an outdoor bandstand. The park operated until 1917 when it was converted to an apricot orchard.

#### Automobile Era

The first automobiles appeared in the Bay Area in the late 1890s, and became common after 1910. East 14th Street/Mission Boulevard (then called County Road) was the major north-south road in the East Bay. In 1923 the California legislature passed the gasoline tax, which guaranteed funds for building and maintaining streets and roads. Also in the early 1920s a large area of the Meek orchard was subdivided. An advertisement published in 1923 by the H. W. Meek Estate (Incorporated) offered various real estate options including: 1) "Orchard Home Sites - right on the car line... or one block off the car line..."; 2) "Pear Orchard Pieces - For suburban homes, with full grown trees right in their prime. (The best paying orchard in the Meek Estate)..."; or 3) "Poultry Farm Pieces - with city water, sewers and new turnpike gravel roads within 10 minutes of the car line..."; and 4) "Poultry, Squab and Pigeon Farms - With city water and sewers. Big enough for 1000 hens or 4000 pigeons...". "All of the above properties have city water and city sewers...Street Cars all close by. Wonderful water level for wells..."

Both elaborate homes and modest bungalows were built on mostly half acre sites of what had been Meek's orchards. However, the area retained a strong agricultural character until after the Second World War. Many properties still have tankhouses suggesting irrigation of once large vegetable gardens or small orchards. Some poultry sheds and small barns remain.

#### Second World War

World War II brought a large number of new people to Alameda County and immediately after the war large scale housing subdivisions replaced most of the remaining tracts of farm land. Only the most intensive agricultural use of the land, nurseries and greenhouses, survived in the area and their numbers have been greatly reduced.

While pre-World War II residential development tended to be houses that differed from one another in size, materials, and architectural style, post World War II residential development can be characterized as large areas densely developed with nearly identical houses on small lots. The post war residential developments are for the most part dependent on the automobile for access to stores, services and employment.

The Nimitz Freeway (Interstate 880) west of the project area opened in the late 1950s. The Route 238 freeway was run through the middle of the study area north of Lewelling Boulevard in the 1960s. This had the greatest effect on the Ashland neighborhood.

Today the project area is for the most part densly developed suburban residential neighborhoods with automobile accessed commercial strips along East 14th Street/Mission Boulevard, Lewelling Boulevard, Foothill Boulevard and to some extent Meekland Avenue. The limited remaining industry in the study area is concentrated on Meekland Avenue with some isolated exceptions.

	No.
•	

#### RECOMMENDATIONS

- We recommend the eventual completion of the following: 1) a comprehensive architectural inventory of the study area which includes an intensive background study, and 2) an archaeological field review of the currently reported site locations.
- Prior to completion of the above we recommend individual assessments of areas that may be impacted by proposed projects.
- Identify the period of significance, and historic character for particular neighborhoods. If development is to occur in the area the Planning Department should review potential projects for their effect on the historic character of the neighborhood as a whole.
- Discourage demolition of structures that embody the history of this area. Agricultural
  buildings appear particularly vulnerable. If demolition must occur, require thorough
  photographic and written documentation of properties to be demolished. Specify
  professional qualifications and require not only documentation of primary structures,
  but of all structures and landscape elements on the property as well as their relation to
  one another and the site.
- Establish visual links (such as flowering fruit trees) between historic properties in areas where infill development interrupts the historic fabric.
- Public education programs:
  - Commission short educational booklets that tell the story of a neighborhood (Four Corners, Ashland, Haywards Park Homestead, and Cherryland) identify the character defining elements of structures typical to the neighborhood, and include simple guidelines for correct and incorrect rehabilitation of these historic structures.
  - Develop self-guided tours of the area.
  - Encourage public events that teach the community about the local history and cultural resources.

	e. Masterialis
	described and the second
e	
	ž.
	to the second se
	e de la companya de l
	the second of the second districts.
	4

#### **BIBLIOGRAPHY**

Almeida, Carlow, Portuguese Immigrants: the Centennial Story of the Portuguese Union of the State of California, San Leandro: P.U.S.C. 1979.

Baker, Joseph E., <u>Past and Present of Alameda County</u>, The S.J. Clarke Publishing Company, Chicago: 1914.

Bohme, Frederick G. "The Portuguese in California", <u>California Historical Society</u> Quarterly 35 (1956): 233-52.

"A Century of Transportation in the East Bay".

Eden Writers, Hayward...The First 100 Years, Hayward: 1975.

Freeman, Leslie J., Alameda County Past and Present, 1946.

Gebhard, David, et. al., <u>The Guide to Architecture in San Francisco and Northern California</u>, Peregrine Smith Books, Salt Lake City: 1985.

Graves, Alvin Ray, "Immigrants in Agriculture, the Portuguese Californians 1850-1970s". unpublished dissertation (UCLA Dept. of Geography) 1977.

Hall, Harwood, Eden Township: Its Agriculture, Hayward Area Historical Society, Hayward: 1997.

Halley, William, <u>The Centennial Yearbook of Alameda County</u>, Wm. Halley, Oakland: 1876.

History of Washington Township, Alameda County, California. Compiled and published by the Country Club, The Woman's Club of Washington Township. 1904.

Hoover, Mildred Brooke, et. al., revised by Douglas E. Kyle, <u>Historic Spots in California</u>, Stanford University Press, Stanford, CA: 1932, revised 1990

Kumar, Puja, "East Fourteenth Street Mission Boulevard, a History", unpublished manuscript. June 1994.

Marciel, Doris, "A History of San Lorenzo", Village Briefs, vol 3-95, May/June 1995.

McAlester, Virginia and Lee McAlester, <u>A Field Guide to American Houses</u>, Alfred A. Knopf, New York, 1997.

Merritt, Frank C. <u>History of Alameda County</u>, California, 2 vols. Chicago S.J. Clarke Pub. Co.: 1928.

Mowry, Emily Yates, "Portuguese Colonies in California: a problem in Race Amalgamation", <u>Out West</u> 33 (Jan 1911) pp. 114-117.

Pap, Leo, The Portuguese-Americans, Twayne Publishers, 1981.

Sandoval, John S., <u>The Ranch of Don Guillermo</u>, <u>A History of Hayward</u>, <u>Castro Valley and San Lorenzo</u>, vol. 1 - the early years: 1843-1890. Mt. Eden Historical, Hayward, CA: 1991.

Soares, Celestino, California and the Portuguese, Lisbon: 1939.

Thompson and West, Offical and Historical Atlas of Alameda County, 1878, reprint 1976.

U.S. Congress, Senate, "Report of the U.S. Immigration Commission". vol. 24, pt. II. Immigrant Farmers in the Western States, Chapter XIV. "Portuguese Farmers about San Leandro, CA. GPO 1911.

U.S. Department of the Interior, National Register Bulletin 15, Washington, D.C.: 1991.

Vaz, August Mark, <u>The Portuguese in California.</u> The Filmer Bros. Press, Taylor & Taylor, San Francisco: 1965.

Wasserman, Fred, CalTrans District 4, Historic Architectural Survey for Proposed Improvements to Interstate 580 Castro Vally and Hayward, CA 04-Ala-580 P.M. 29.6-31.7, 04215 - 410911. 1981.

Wollenberg, Charles, Golden Gate Metropolis, Perspectives on Bay Area History, Institute of Governmental Studies, University of CA, Berkeley, 1985.

Wood, M.W., <u>History of Alameda County</u>, 1883. (reprinted in 1969 by Holmes Book Company, Oakland.

## **MAPS**

Alameda County, <u>Highways Alameda County</u>, <u>California</u>, Alameda County Roads Outside of incorporated Cities, Geo. A. Posey, County Surveyor, Feb. 1933.

Alameda County, Roads and Highways in Alameda County and Vicinity, Compiled by Burnett Hamilton, County Surveyor, 1938.

Allardt, G.F., Official Map of Alameda County, 1874.

State of California, Department of Water Resources, Hayward Quadrangle, 1959.


Thompson and West, Offical and Historical Atlas of Alameda County, 1878 (reprint 1976).

U.S. Army Map Service, Hayward Quad, 1946 (1947).

U.S. Department of the Interior. USGS. <u>Hayward(s)</u> Quadrangle, 1899 (reprint 1913), 1915, 1947, 1950, 1959, 1968, 1973, 1980.

U.S. Department of War. U.S. Army Corps of Engineers. Tactical Maps, 1941, 1942.

reprinted in Hall, Harwood, Eden Township: Its Agriculture, Hayward Area Historical Society, 1997. p. 279. (no source identified)



POULTRY. SQUAD AND PIGEON FARMS.—With city water and sewers. Big enough for 1000 hens or 4000 pigeons (which are bringing an income of \$4.50 a pair a year right now), on terms of \$145 down and \$15 a month. No interest and no taxes for 1 year.

ORCHARD HOME SITES—Right on the car line with every modern city improvement and big, fine trees for \$140 down or one block of the car line for from \$85 to \$110 down.

APRICOT ORCHARD PRICES—With full grown, full bearing trees, macadamized streets, concrete curbs and gutters, cement side-walks, city water, sewers, gas, electricity, etc., in the city limits of Hayward for \$100 down and \$10 a month, plus interest at 6 per cent.

BULB AND NURSERY LAND—Pronounced by expert nursery men as the finest bulb land they ever inspected. (Burbank has repeatedly stated this land cannot be excelled for flowers and berries.) Equipped with city water and sewers, in pieces 100x246, for \$145 down and \$15 a month; no interest and no taxes for large.

PEAR ORCHARD PIECES—For suburban homes, with full grown trees right in their prime. (The best paying orchard in the Meck Eltate) with improvements similar to the above for \$120 down and \$12 a month, plus interest at 6 per cent.

POULTRY FARM PIECES—With city water, sewers and new turnpike gravel roads, within 10 minutes of the car line. Size 100x246 for \$150 down and \$15 a month, No interest and no taxes for 1 year.

STRAWBERRY LAND
—Now planted to strawberries, yielding over \$4000 per acre a year. (Price includes the plants.) The richest berry land in Alameda county. 100x240 ft., pieces, for \$150 down and \$15 a month. No interest and no taxes for 1 year. City water and sewers.

PRUNE ORCHARD PIECES—With city water and sewers. Close to S. P. depot. Capable of big returns. Full grown trees. Magnificent property. Size 72x308, for \$170 down and \$17 a month. No interest and no taxes for I year.

All of the above properties have city water and city sewers. Schools, Stores, Churches, Theaters, Street Cars all close by, Wonderful water level for wells. Superb climate that strikes the medium between San Francisco fog and the valley heat YOU BUY DIRECT OF THE OWNERS

# H. W. Meek Estate

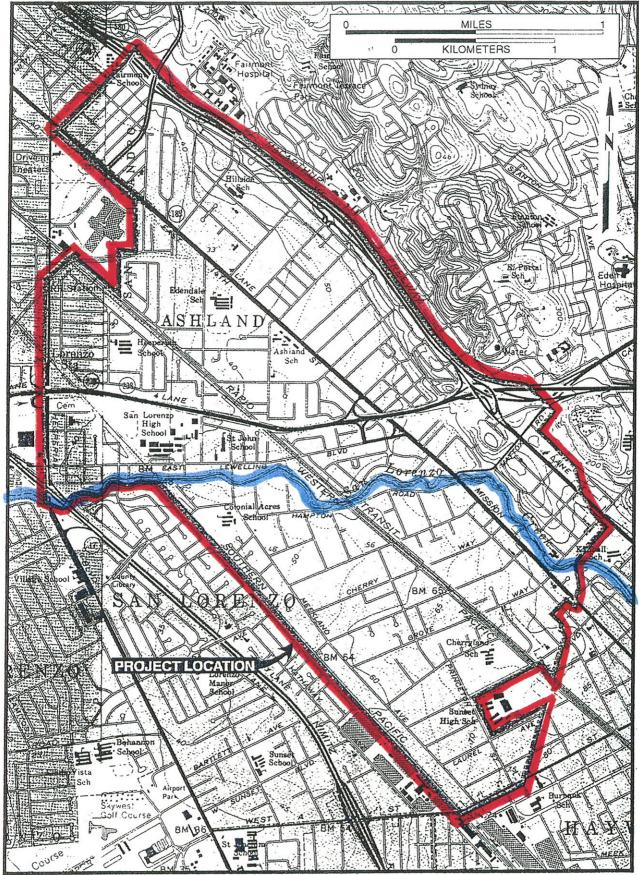
(INCORPORATED)

Main Office, 702 Syndicate Building, Cakland. Phone Oak, 7820 Orchard Sales Office, Castro St. and Sunset Boulevard, Hayward San Francisco Office, 510 Balboa Building. Phone Sutter 2919

	* What describes
	Approximation as
•	
	: : :
	***************************************
	***************************************

PROJECT LOCATION

p Toppionisses or
App. 100 - 1
nement for the second section of the second



Project Location (USGS San Leandro, Calif. 1973 and Hayward, Calif. 1980)

		Section 2
		201
•		
		\ \ \ \ \ \ \ \ \ \ \ \ \ \ \ \ \ \ \

**SURVEY FORM** 

Months of the con-
Approximation of the control of the
2
7
The second secon

# Ashland/Cherryland - Alameda County Cultural Resources Survey

APN Address:

Photo ref:

roll#

frame #

Historic outbuildings:

Appears significant.

yes

possibly

 $\mathbf{n}$ 

• Integrity

yes

possibly

no

- Architectural description
  - character-defining features
  - height/massing
  - materials
  - roof form
  - doors and windows
- Estimated date of construction:
- Structural conditions
  - original bldg.

good fair

poor

- alterations

good fair

poor

in character? yes no

- additions

good fair

poor

in character? yes no

· Relation of building to its setting

- setback
- contribution to neighborhood character (continuity of streetscape)
- significant landscape features
- Historic Use
- Current Use

Additional Info:

Surveyors: date:

gs s s saident. . 

**SURVEY SUMMARY CHART** 

Not .	
	Mariana
	A second control of the second control of th
	Section 1
	A series
·	***************************************
	-
	***************************************
***************************************	
i de la companya de l	
Service response	

Address	APN	Ret	Drovious	1	, , 11		
		Constr.	Survey	Lype	Historic Notable	Prelim.	Comment
		Date	fa : ta		iveignbornood	Evaluation	
340 Albion Ave.		1890		One story house.	4 Corners	Z	Altered
430 Albion Ave.		1920		Craftsman Bungalow	4 Comers	D	4 X.C.A.V.A.
16064 Ashland Ave.		1890		One story house.	Ashland	, 4	Other small structures on site
16120 Ashland Ave.		1920?		Two story structure.	Ashland	Z	Nursery office, altered noor condition
*16225 Ashland Ave.		1900		One story house.	Ashland	Ъ	*Address approx., none posted, altered.
16227 Ashland Ave.		1910		One story house.	Ashland	2	offered
16233 Ashland Ave.		1900		One story house.	Ashland	Z Z	altered.
16239 Ashland Ave.		1948		One story house.	Ashland	Ъ	stone wall
16284 Ashland Ave.		1949		Simple postwar house	Ashland	z	Attached garage
16288 Ashland Ave.		1910		One story house.	Ashland	P	windows renlaced
16294 Ashland Ave.		1890		Queen Anne Cottage	Ashland	X	Tankhouse
16298 Ashland Ave.		1900	-	One story house.	Ashland	Y	
16440 Ashland Ave.		1965		two story community	Ashland	Z	Moose Lodge. possible cultural
16/6/ Achland Ass		000,		centel.			significance.
10404 Asimand Ave.		1900		One story house.	Ashland	Y	
16467 Ashland Ave.	·	1920		Greenhouses	Ashland	¥	Nursery. House not architecturally distinguished.
16500 Ashland Ave.		1920		Greenhouses	Ashland	¥	Nursery. Japanese house and garden ca, 1965.
16600 Ashland Ave.		1949		Two story Convent	Ashland	X	St. John's Church property. See also 264
16663 Ashland Ave.		1925		One story bungalow.	Ashland	Ъ	Spanish Colonial Revival
972 Bevilaqua St.	٠	1949	Caltrans 1981	One story stucco tract house		z	Prototype of neighborhood.
20800 Birch St.		1949		one story house		Z	Important site, merits further research. (At Mattox Rd.)
20844 Birch St.		1920	Caltrans 1981	one story house		Z	
20997 Birch St.		1890		Queen Anne cottage	Haywards Park Homestead	Ъ	altered.
21455 Birch St.		1865		Colonial Revival Church.	Haywards Park Homestead	X	"Pioneer Chapel" Structure moved ca. 1948
21455 Birch St.		1948		Colonial Revival Church complex	Haywards Park Homestead	Ъ	Eden United Church of Christ
254-262 Blossom Way		1920		two story "duplex"	Meek Orchards	z	altered.

269 Blossom Way	1920	Craftsman Bungalow.	Meek Orchards	Z	altered. Tankhouse.
402 Blossom Way	1920	Craftsman Bungalow.	Meek Orchards	Z	altered. Tankhouse.
411 Blossom Way	1920	one story house	Meek Orchards	ď	Colonial Revival features
514 Blossom Way	1920	Agricultural Bldgs.	Meek Orchards	P	poor condition. chicken shed.
539 Blossom Way	1920	Craftsman Bungalow	Meek Orchards	Ь	
632 Blossom Way	1920	Craftsman Bungalow	Meek Orchards	Ъ	altered.
650-688 Blossom	1920	Mission Revival	Meek Orchards	Ъ	altered. at railroad.
Way		Commercial			
725 Blossom Way	1920	Craftsman Bungalow	Meek Orchards	Z	altered.
773 Blossom Way	1920	Craftsman Bungalow	Meek Orchards	Y	Tankhouse.
774 Blossom Way	1920	Craftsman Bungalow	Meek Orchards	z	Poor condition.
*820 Blossom Way	1940	Two story Period Revival house	Meek Orchards	N/A	*Address approx., none posted. Windows
824 Blossom Way	1920	Craftsman Bungalow	Meek Orchards	Q.	Porch enclosed Tankhouse
915 Blossom Way	1920	Craftsman Bungalow	Meek Orchards	P	Garage contemporary with house.
952 Blossom Way	1920	English cottage	Meek Orchards	Ъ	THE STANDARD OF THE STANDARD O
989 Blossom Way	1920	Craftsman Bungalow	Meek Orchards	Ā	poor condition.
17370 Boston Rd.	1920	Craftsman Bungalow	Meek Orchards	Ъ	Across road from Meek Mansion
20586 Cambridge Ave	1920	Craftsman / Prairie	Meek Orchards	ď	
535 Сһелту Way	1920	Spanish Colonial	Meek Orchards	Ъ	
		Kevival bungalow			
546 Cherry Way	1920	stucco Craftsman Bungalow	Meek Orchards	<b>Δ</b> .,	Garage contemporary with house.
566 Сһепу Way	1920	Spanish Colonial Revival hungalow	Meek Orchards	P	Large attached garage (probably added
567-569 Сhепту Way	1920	Craftsman Bungalow	Meek Orchards	ď	siding altered. Tankhouse.
698 Cherry Way	1920	Craftsman Bungalow	Meek Orchards	P/N	altered. rear lot developed.
741 Cherry Way	1920	Craftsman Bungalow	Meek Orchards	P	Tankhouse.
758 Cherry Way	1920	Two story Craftsman Bungalow	Meek Orchards	Ь	altered. rear lot developed.
802 Cherry Way	1935	One story Tudor Revival house	Meek Orchards	٠ ط	
838 Cherry Way	1920	Craftsman Bungalow	Meek Orchards	ď	altered. Tankhouse.
839 Cherry Way	1920	Craftsman Bungalow	Meek Orchards	P	altered.
851 Сћепу Wау	. 1975?	Two story house	Meek Orchards	z	May be altered older house. Tankhouse.  Needs further research.
858 Cherry Way	1920	Craftsman Bungalow	Meek Orchards	P	windows replaced.
		-			

One story, central hall house.	One story, central I house.
Postwar "duplex" tract One story, central hall house.	Postwar "duplex" to One story, central I house.
One story, central hall house.	One story, central had house.
Modern Community Center	Modern Community Center
One story apartments	One story apartments
One story Moderne house.	One story Moderne house.
Craftsman Bungalow	Craftsman Bungalow
Stucco bungalow	Stucco bungalow
One story house	One story house
One story duplexes	One story duplexes
one story asymmetrical house	one story asymmetrical house
Craftsman Bungalow	Craftsman Bungalow
Gothic Revival House	Gothic Revival Hous
one story house	one story house
Eccentric starce	Eccentric stricco
Craftsman Bungalow	Craftsman Bungalow
Queen Anne Cottage	Oueen Anne Cottage
Queen Anne Cottage	Queen Anne Cottage
One story house	One story house
One story house	One story house
One story house	One story house
Post war tract house	Post war tract house
central hall house.	central hall house.
one story house	one story house
two story Period	two story Period
Kevival house	Revival house

					and agricultural structure.
265 Grove Way	1920	Craftsman Bungalow	Meek Orchards	Ъ	windows replaced.
285 Grove Way	1920	Craftsman Bungalow	Meek Orchards	P/N	possibly altered.
294 Grove Way	1920	Craftsman Bungalow	Meek Orchards	Д	altered. Tankhouse and fruit drying structure.
360 Grove Way	1920	Craftsman Bungalow	Meek Orchards	P/N	altered
373 Grove Way	1920	Stucco Craftsman Bungalow	Meek Orchards	۵,	enclosed porch
395 Grove Way	1920	Spanish Colonial Revival Bungalow	Meek Orchards	ď	window replaced
396 Grove Way	1920	Stucco Craftsman Bungalow	Meek Orchards	z	altered
435 Grove Way	1920	Craftsman Bungalow	Meek Orchards	z	windows altered, addition at rear
438 Grove Way	1920	eccentric Stucco Bungalow	Meek Orchards	Q,	
448 Grove Way	1920	Craftsman Bungalow	Meek Orchards	z	Windows altered Tankhouse
475 Grove Way	1925	One story Period Revival house	Meek Orchards	D.	
486 Grove Way	1920	Craftsman Bungalow	Meek Orchards	z	altered.
493 Grove Way	1925	One story Period Revival house	Meek Orchards	ď	
536 Grove Way	1930	Large two story Spanish Colonial Revival house	Meek Orchards	Y	
564 Grove Way	1920	Large two story house.	Meek Orchards	Y	Prairie Style features
636 Grove Way	5161	Large two story Mediterranean Revival house	Meek Orchards	V	
641 Grove Way	1920	one story stucco bungalow	Meek Orchards	Ā	
657 Grove Way	1920	Craftsman Bungalow	Meek Orchards	P/N	Addition at rear.
689 Grove Way	1920	one story stucco bungalow	Meek Orchards	a.	may be altered.
711 Grove Way	1920	Craftsman Bungalow	Meek Orchards	Ā	
729 Grove Way	1920	Craftsman Bungalow	Meek Orchards	P	
730 Grove Way	1920	Craftsman Bungalow	Meek Orchards	Ъ	Tankhouse.
752 Grove Way.	1920	one story stucco	Meek Orchards	بم	Porch partially glazed.

	Q		*Address approx., none posted.	window openings possibly altered.	bridges San Lorenzo Creek at Mission	garage.	possibly altered.	some alterations over time.		altered,		altared	arei va.	Meek Mansion and Carriage House. National Remister	*Address approx none nosted	Altered.	alum, windows	altered porch.	Street trees	Second story addition, small nump house?	*Address approx., none posted.	small cottage at rear, contemporary with house.	small cottage at rear
Ф	Ā	ď	Ъ	Þ	Y	Ъ	P	Y.	Ъ	Ъ	۵	Z	Ъ	¥	Ь	P	P/N	P/N	P/Y	P/N	P	P	Ā
Meek Orchards	Meek Orchards	Meek Orchards	Meek Orchards	Meek Orchards	Haywards Park Homesteads	Haywards Park	Haywards Park Homesteads	Haywards Park Homesteads	Haywards Park Homesteads	Haywards Park	Meek Orchards	Meek Orchards	Meek Orchards	Meek Orchards	Meek Orchards	Meek Orchards	Meek Orchards	Meek Orchards	Meek Orchards	Meek Orchards	Meek Orchards	Meek Orchards	Meek Orchards
one story stucco	one story revival	Spanish Colonial Revival bungalow	Spanish Colonial Revival bungalow	English cottage stucco bungalow	Reinforced concrete bridge	Brick industrial bldg.	Craftsman Bungalow	one story Italianate house	Stucco Craftsman Bungalow	one story house	one story house	one story house	Mission Revival Bungalow	Large Italianate house and carriage house	Craftsman Bungalow	Large one story house	one story house	one story house	Street trees	Craftsman Bungalow	Spanish Colonial Revival bungalow	one story house	English cottage
								•														•	
1920	1930	1930	1925	1920	1915	1950	1920	1880	1920	1890	1925	1920	1930	1869	1920	1900	1925	1925		1920	1920	1910	1920
759 Grove Way	770 Grove Way	771 Grove Way	*780 Grove Way	921 Grove Way	Grove Way Bridge	1015 Grove Way	1095 Grove Way	1129 Grove Way	1145 Grove Way	1259 Grove Way	145 Hampton Ave.	161 Hampton Ave.	171 Hampton Ave.	240 Hampton Ave.	*251 Hampton Ave.	278 Hampton Ave.	319 Hampton Ave.	377 Hampton Ave.	Hampton Ave.	451 Hampton Ave.	*501 Hampton Ave.	646 Hampton Ave.	670 Hampton Ave.

afisman Meek Orchards P  adisman Meek Orchards P  bulbex Meek Orchards P  a Bungalow Meek Orchards N  buse with 4 corners Y  buse with 4 corners N  buse Ashland P  buse Ashland P  buses Ashland P  buse Ashland P				hinoalow			
fampton Ave.         1920         Stucco Craftsman         Meek Orchards         P           fampton Ave.         1940         large Period Revival         Meek Orchards         P           42 Hampton         1945         Moderne duplex         Meek Orchards         P           42 Hampton         1920         Craftsman Bungalow         Meek Orchards         N           D Hesperian         1864         Cemetery         4 corners         Y           D Hesperian         1800         Caltrans 1981         decemental Accental Accental St.         N           Enedall St.         1880         Caltrans 1981         decemental Accental St.         N           Endall St.         1950         Caltrans 1981         one story house with Accental St.         Accental St.         N           Endall St.         1950         Caltrans 1981         one story house         Actification Proceeds         Actification Proceeds         Actification Proceeds         N           I Kent Ave         1880         Caltrans 1981         one story house         Actification Proceeds         Actification Proceeds         Actification Proceeds         Actification Proceeds         N           I Kent Ave         1920         Caltrans 1981         Caltrans 1981         Actification Proceeds         Ac	688 Hampton Ave.	1930		Mediterranean Revival	Meek Orchards	۵	
42 Hampton         1940         large Period Revival         Meek Orchards         P           42 Hampton         1945         Moderne duplex         Meek Orchards         P           9 Haviland Ave.         1920         Cratfsman Bungalow         Meek Orchards         N           9 Hesperian         1900         Cratfsman Bungalow         Meek Orchards         N           1 Hesperian         1900         Cratfrans 1981         alered two story         N           1 Hesperian         1950         Caltrans 1981         alered two story         N           1 Kent Ave         1940         Caltrans 1981         one story house         Ashland         Y           1 Kent Ave         1950         Caltrans 1981         one story house         Ashland         Y           2 Kent Ave         1950         Caltrans 1981         one story house         Ashland         P           2 Kent Ave         1950         Caltrans 1981         one story house         Ashland         P           2 Kent Ave         1920         Caltsman Bungalow         Ashland         P           3 Kent Ave         1920         Caltsman Bungalow         Ashland         P           3 Kent Ave         1920         Caltsman Bungalow         A	708 Hampton Ave.	1920		Stucco Craftsman Bungalow	Meek Orchards	Q,	Enclosed porch. agricultural building at rear.
42 Hampton         1945         Moderne duplex         Meek Orchards         P           D. Haviland Ave.         1920         Craftsman Bungalow         Meek Orchards         N           D. Hesperian         1864         Cemetary         4 corners         Y           D. Hesperian         1900         one story house with         4 corners         N           Edesperian         1900         Caltrans 1981         altered two story         N         N           Endall St.         1950         Caltrans 1981         altered two story         N         N           Endall St.         1950         Caltrans 1981         altered two story         N         N           I Kent Ave         1890         Caltrans 1981         altered two story         Ashland         Y           I Kent Ave         1890         Queen Anne cottage         Ashland         Y           I Kent Ave         1920         Cartisman Bungalow         Ashland         P           O Kent Ave         1920         Cartisman Bungalow         Ashland         P           O Kent Ave         1920         Cartisman Bungalow         Ashland         N           A Kent Ave         1920         Cartisman Bungalow         Ashland         N	794 Hampton Ave.	1940		large Period Revival house	Meek Orchards	a,	small cottage at rear
P Haviland Ave.         1920         Crafsman Bungalow         Meek Orchards         N           10 Hesperian         1864         Cemetry         4 corners         Y           2 Hesperian         1900         one story house with second story addition.         4 corners         N           2 Hesperian         1880         Caltrans 1981         one story house         N         N           2 Hesperian         1950         Caltrans 1981         one story tract house         Ashland         P           2 Kent Ave         1940         Large barn         Ashland         P         P           3 I Kent Ave         1945         apartment block         Ashland         P           5 Kent Ave         1920         Craftsman Bungalow         Ashland         P           10 Kent Ave         1920         Craftsman Bungalow         Ashland         P           10 Kent Ave         1920         Craftsman Bungalow         Ashland         N           1 Kent Ave         1920         Craftsman Bungalow         Ashland         N           1 Kent Ave         1920         Craftsman Bungalow         Ashland         Y           1 Kent Ave         1920         Craftsman Bungalow         Ashland         Y <t< td=""><td>938-942 Hampton Ave.</td><td>1945</td><td></td><td>Moderne duplex</td><td>Meek Orchards</td><td>ď</td><td></td></t<>	938-942 Hampton Ave.	1945		Moderne duplex	Meek Orchards	ď	
Ob Hesperian         1864         Cemetery         4 corners         Y           2 Hesperian         1900         one story house with farmhouse.         4 corners         N           2 Endall St.         1880         Caltrans 1981         one story tract house         N           Exent Ave         1940         one story tract house         N           1 Kent Ave         1890         Large barn         Ashland         P           2 Kent Ave         1890         Oueen Anne cottage         Ashland         P           3 Kent Ave         1900         one story house         Ashland         P           5 Cent Ave         1900         one story house         Ashland         P           6 Kent Ave         1900         one story house         Ashland         P           7 Kent Ave         1920         Craftsman Bungalow         Ashland         P           8 Kent Ave         1920         Craftsman Bungalow         Ashland         P           9 Kent Ave         1920         Craftsman Bungalow         Ashland         P           1 Kent Ave         1930         Craftsman Bungalow         Ashland         P           1 Kent Ave         1930         Craftsman Bungalow         Ashland	21129 Haviland Ave.	1920		Craftsman Bungalow	Meek Orchards	Z	altered.
P. Hesperian         1900         one story house with second story addition.         A corners         N           kendall St.         1880         Caltrans 1981         allered two story addition.         N           kendall St.         1950         Caltrans 1981         one story tract house         N           1 Kent Ave         1940         Large barn         Ashland         P           2 Kent Ave         1950         Queen Anne cottage         Ashland         P           2 Kent Ave         1920         one story house         Ashland         P           2 Kent Ave         1920         Craftsman Bungalow         Ashland         P           2 Kent Ave         1920         Craftsman Bungalow         Ashland         P           3 Kent Ave         1890         Craftsman Bungalow         Ashland         P           4 Kent Ave         1940	*15400 Hesperian Blvd.	1864		Cemetery	4 comers	<b>A</b>	*Address approx., none posted. San Lorenzo Pioneer Cemetery; CA. Point of Historical Interest.
Rent         Caltrans 1981         altered two story         N           e         1950         Caltrans 1981         Ashland         N           ve         1890         In e story bouse         Ashland         Y           kent         1890         Large barn         Ashland         Y           kent         1945         Queen Anne cottage         Ashland         Y           kent         1945         apartment block         Ashland         P           ve         1920         One story bouse         Ashland         P           ve         1920         Craftsman Bungalow         Ashland         Y           ve         1920         Craftsman Bungalow         Ashland         Y           ve         1920         Craftsman Bungalow         Ashland         Y           ve         1940         One story house         Ashland         P           ve         1930         One story house         Ashland<	15542 Hesperian Blvd.	1900		one story house with second story addition.	4 corners	Z	altered. Tankhouse.
e         1950         Caltrans 1981         one story tract house         Ashland         N           ve         1890         Large barn         Ashland         Y           ve         1890         Queen Anne cottage         Ashland         Y           Kent         1945         qpartment block         Ashland         Y           ve         1900         one story house         Ashland         P           ve         1920(7)         several houses         Ashland         P/N           ve         1920         Craftsman Bungalow         Ashland         P/N           ve         1920         Craftsman Bungalow         Ashland         P/N           ve         1920         Greenhouses         Ashland         P/N           ve         1890(7)         small industrial         Ashland         Y           ve         1920         Craftsman Bungalow         Ashland         Y           ve         1920         Craftsman Bungalow         Ashland         Y           ve         1920         Craftsman Bungalow         Ashland         Y           ve         1940         Craftsman Bungalow         Ashland         Y           ve         1940 <td>663 Kendall St.</td> <td>1880</td> <td>Caltrans 1981</td> <td>altered two story farmhouse.</td> <td>·</td> <td>Z</td> <td>altered former farmhouse.</td>	663 Kendall St.	1880	Caltrans 1981	altered two story farmhouse.	·	Z	altered former farmhouse.
1940         one story house         Ashland         P           1890         Large barn         Ashland         Y           1890         Queen Anne cottage         Ashland         Y           1945         apartment block         Ashland         Y           1900         one story house         Ashland         P           1920(7)         several houses         Ashland         P           1920         Craftsman Bungalow         Ashland         P/N           1920         Greenhouses         Ashland         P/N           1890(7)         small industrial         Ashland         P/N           1890         Religious complex         Ashland         Y           1940         one story house         Ashland         Y           1890         one story house         Ashland         Y           1890 </td <td>706 Kendall St.</td> <td>1950</td> <td>Caltrans 1981</td> <td>one story tract house</td> <td></td> <td>Z</td> <td></td>	706 Kendall St.	1950	Caltrans 1981	one story tract house		Z	
nt         1890         Lage barn         Ashland         Y           nt         1890         Queen Anne cottage         Ashland         Y           nt         1945         apartment block         Ashland         P           nt         1900         one story bouse         Ashland         P           nt         1920(7)         several houses         Ashland         P           nt         1920         Craftsman Bungalow         Ashland         P/N           nt         1920         Greenhouses         Ashland         P/N           nt         1920         Greenhouses         Ashland         P/N           nt         1890(7)         small industrial         Ashland         P/N           nt         1920         Craftsman Bungalow         Ashland         P/N           nt         1940         one story house         Ashland         Y           nt         1940         one story house         Ashland         Y           nt         1930         one story house         Ashland         Y           nt         1890         one story house         Ashland         Y           nt         1890         one story house         Ashla	16331 Kent Ave	1940		one story house	Ashland	Ā	
apartment block         Ashland         Y           1945         apartment block         Ashland         P           1900         one story house         Ashland         P           1920(?)         several houses         Ashland         P           1920         Craftsman Bungalow         Ashland         P           1920         Craftsman Bungalow         Ashland         P           1920         Greenhouses         Ashland         P           1920         small industrial         Ashland         P           1890         Religious complex         Ashland         P           1920         Craftsman Bungalow         Ashland         P           1920         one story house         Ashland         P           1920         one story house         Ashland         Y           1920         one story house         Ashland         Y           1930         one story house         Ashland         Y           1930         one story house         Ashland         P           1890         one story house         Ashland         P	*16331 Kent Ave	1890		Large barn	Ashland	Y	*Address approx., none posted. Barn.
1945         apartment block         Ashland         P           1900         one story house         Ashland         P           1920(?)         several houses         Ashland         P/N           1920         Craftsman Bungalow         Ashland         P/N           1920         Greenhouses         Ashland         P/N           1890(?)         small industrial         Ashland         P/N           1890         Religious complex         Ashland         Y           1920         Craftsman Bungalow         Ashland         Y           1920         one story house         Ashland         Y           1920         one story house         Ashland         Y           1930         one story house         Ashland         Y           1930         stucco bungalow         Ashland         P           1930         one story house         Ashland         P           1890         one story house         Ashland         P           1890         one story house         Ashland         P           1890         one story house         Ashland         P	*16341 Kent Ave	1890		Queen Anne cottage	Ashland	Y	*Address approx., none posted.
1900         one story house         Ashland         P           1920(7)         several houses         Ashland         P/N           1920         Craftsman Bungalow         Ashland         P/N           1920         Greenhouses         Ashland         N           1920         Greenhouses         Ashland         P/N           1890(7)         small industrial         Ashland         P/N           1890         Craftsman Bungalow         Ashland         Y           1940         one story house         Ashland         Y           1890         one story house         Ashland         Y           1890         one story house         Ashland         P	16400 - 16406 Kent Ave.	1945		apartment block	Ashland	Д	small addition at northeast.
1920(?)         several houses         Ashland         P           1920         Craftsman Bungalow         Ashland         P/N           1920         Craftsman Bungalow         Ashland         N           1920         Greenhouses         Ashland         P           1890         Religious complex         Ashland         P/N           1920         Craftsman Bungalow         Ashland         Y           1920         One story house         Ashland         P/N           1940         one story house         Ashland         Y           1930         one story house         Ashland         Y           1930         stucco bungalow         Ashland         P           1890         one story house         Ashland         P           1890         one story house         Ashland         P           1890         one story house         Ashland         P	*16410 Kent Ave	1900		one story house	Ashland	P	*Address approx., none posted.
1920         Craftsman Bungalow         Ashland         P/N           1920         Craftsman Bungalow         Ashland         N           1920         Greenhouses         Ashland         P/N           1890         Religious complex         Ashland         Y           1920         Craftsman Bungalow         Ashland         N           1920         One story house         Ashland         N           1930         one story house         Ashland         Y           1890         one story house         Ashland         Y           1890         one story house         Ashland         P           1890         one story house         Ashland         Y           1890         one story house         Ashland         Y           1890         one story house         Ashland         Y	16412 Kent Ave	1920(?)		several houses	Ashland	P	access limited, requires further research.
1920         Craftsman Bungalow         Ashland         N           1890(7)         Greenhouses         Ashland         P/N           1890         Religious complex         Ashland         Y           1920         Craftsman Bungalow         Ashland         N           1920         One story house         Ashland         N           1930         stucco bungalow         Ashland         Y           1890         one story house         Ashland         Y           1890         one story house         Ashland         P	16418 Kent Ave	1920		Craftsman Bungalow	Ashland	P/N	porch altered.
1920         Greenhouses         Ashland         P/N           1890(?)         small industrial         Ashland         P/N           1890         Religious complex         Ashland         Y           1920         Craftsman Bungalow         Ashland         N           1940         one story house         Ashland         Y           1930         stucco bungalow         Ashland         P           1890         one story house         Ashland         P	*16440 Kent Ave	1920	,	Craftsman Bungalow	Ashland	N	*Address approx., none posted. porch altered.
1890(?)         Religious complex         Ashland         P/N           1890         Religious complex         Ashland         Y           1920         Craftsman Bungalow         Ashland         N           1940         one story house         Ashland         P/N           1890         one story house         Ashland         P	16450 Kent Ave	1920	į	Greenhouses	Ashland	P	nursery.
1890         Religious complex         Ashland         Y           1920         Craftsman Bungalow         Ashland         N           1940         one story house         Ashland         P/N           1890         one story house         Ashland         Y           1930         stucco bungalow         Ashland         P           1890         one story house         Ashland         P           1890         one story house         Ashland         P           1890         one story house         Ashland         Y	16473 Kent Ave	(;)0681		small industrial	Ashland	P/N	altered. requires further research.
1920         Craftsman Bungalow         Ashland         N           1940         one story house         Ashland         Y           1890         one story house         Ashland         Y           1930         stucco bungalow         Ashland         P           1890         one story house         Ashland         P           1890         one story house         Ashland         Y	16490 Kent Ave	1890		Religious complex	Ashland	Ā	Holy Ghost Association Hall. Additions. Culturally significant, Portuguese.
1940         one story house         Ashland         P/N           1890         one story house         Ashland         Y           1930         stucco bungalow         Ashland         P           1890         one story house         Ashland         P           1890         one story house         Ashland         Y	16497 Kent Ave	1920		Craftsman Bungalow	Ashland	Z	altered. Spanish Colonial Revival features. Tankhouse.
1890         one story house         Ashland         Y           1930         stucco bungalow         Ashland         P           1890         one story house         Ashland         P           1890         one story house         Ashland         Y	16500 Kent Ave	1940		one story house	Ashland	P/N	
1930         stucco bungalow         Ashland         P           1890         one story house         Ashland         P           1890         one story house         Ashland         Y	16503 Kent Ave	1890		one story house	Ashland	Y	
1890     one story house     Ashland     P       1890     · one story house     Ashland     Y	16520 Kent Ave	1930		stucco bungalow	Ashland	Ď	Spanish Colonial Revival features.
1890 one story house Ashland	16540 Kent Ave	1890		one story house	Ashland	P	windows altered. Barn.
	16560 Kent Ave	1 1890		one story house	Ashland	Y	

	Prototype of deep lot development		visually obscured, needs further research.		Two newer small houses built between	historic house and street.	Sau Potento mgn ochon	"Eligible for local listing only".		bldg. at street.	several small bldgs. on site (now	testucinat, tormerly agricultural?)		several small bldgs. on site (now	residential, formerly agricultural?)		Several small bldes on site (now	residential, formerly agricultural?)		*Address approx., none posted.		St. John's Catholic Church, school, gym.,	*Address approx., none posted. Windows	aitered.		altered.	¥ A 13 3 3 3 3 3 3 3 3 3 3 3 3 3 3 3 3 3	"Address approx none nosted
	PY		전	Z	ď	d	1	¥	P/N		<u>, , , , , , , , , , , , , , , , , , , </u>			<u>~</u>			Ъ	·		Δ.	-	<b>-</b>	Z	Ь	z	Y/P	<u> </u> a.	<u>-</u>
A 25.15.1.3	Ashland		Ashland			4 Corners		4 Corners															,			4 Corners	4 Comers	
One story borrea	"bungalow court"		one story house	stucco tract house	one story house(s)	School		Large laurel or bay	Craftsman Bungalow	one story stross	house; older small	wood structures at	, c.c.	one story stucco	wood structures at	rear.	Craftsman Bungalow;	older small wood	su uctures at rear.	Eccentric Period Revival bonse	Mediterranean Revival	religious complex	one story house	one story house	tract house	two story Italianate	Stucco Craftsman	
			Coltana 1001	Califalls 1961	•	,																			Caltrans 1981			
1890	1945	1910(2)	1046	0001	1900	1960			1920	1900/	1950		1900/	1940			1900/	1920	1047	194/	1925-	1955	1920	1910	1950	1880	1920	
									31																		h0	
16561 Kent Ave	16626 - 16638 Kent   Ave.	16640 Kent Ave	17237 Langton Way	240 - 244 I aurel	Ave.	50 East Lewelling	O Bast I amolitica	Blvd.	75-77 East Lewelling Blvd.	177 East Lewelling	Blvd.		181 East Lewelling	Blvd.		, , , , , , , , , , , , , , , , , , ,	195 East Lewelling		*205 East Lewelling	Blvd.	264 East Lewelling	Blvd.	*405 East Lewelling Blvd.	407 East Lewelling Blvd.	732 East Lewelling Blvd.	130 West Lewelling Blvd.	*240 West Lewelling	ָרָבְיּבְיּבְיּבְיּבְיּבְיִבְּיִבְיִבְיִבְיִבְיִבְיִבְיִבְיִבְּיִבְיִבְיִבְיִבְיִבְיִבְיִבְיִבְיִבְיִבְ

West Lewelling         1910         one story house         4 Corners         N           Vest Lewelling         1920         Caditams 1981         Caditams Dungalow         4 Corners         N           Vest Lewelling         1920         Strucco Craftsman         4 Corners         P           4 Locust St         1920         Strucco Craftsman         P         P           4 Locust St         1920         Caditams 1981         Craftsman Bungalow         4 Corners         P           5 Locust St         1890         One story house         Haywards Park         P         P           5 Locust St         1890         One story house         Haywards Park         P         P           5 Locust St         1890         One story house         Haywards Park         P         P           5 Locust St         1890         One story house         Haywards Park         P         P           5 Locust St         1890         One story house         Haywards Park         P         P           6 Locust St         1940         Caditams 1981         One story tact house         Haywards Park         N           1 Locust St         1950         Caditams 1981         One story storco         N         N      <	r.i.d			_			
elling         1910         one story house         4 Corners         N           elling         1920         Craftsman Bungalow         4 Corners         P           St         1920         Stucco Craftsman         4 Corners         P           St         1916         Caltrans 1981         Craftsman Bungalow         Haywards Park         N           St         1890         one story house on Haywards Park         P/N           St         1890         one story house on Haywards Park         P/N           St         1890         one story house         Haywards Park         P           St         1890         one story house         Haywards Park         P           St         1890         one story house         Haywards Park         P           St         1940         one story house         Haywards Park         Y           St         1950         Caltrans 1981         One story house         Homesteads           St         1950         Caltrans 1981         One story house         Homesteads           St         1950         Caltrans 1981         One story tract house         N           cs         1949         Caltrans 1981         One story tract house         N <td>*310 West Lewelling Blvd.</td> <td>1910</td> <td></td> <td>one story house</td> <td>4 Corners</td> <td>Z</td> <td>*Address approx., none posted. Altered.</td>	*310 West Lewelling Blvd.	1910		one story house	4 Corners	Z	*Address approx., none posted. Altered.
elling         1920         Craftsman Bungalow         4 Corners         P           elling         1920         Stucco Craftsman         4 Corners         P           St         1916         Caltrans 1981         Craftsman Bungalow         Haywards Park         N           St         1890         one story house on haywards Park         P/N           St         1890         one story house on Haywards Park         P           St         1890         one story house         Haywards Park         P           St         1940         one story house         Haywards Park         Y           St         1920         Craftsman Bungalow         Haywards Park         Y           St         1920         Craftsman Bungalow         Haywards Park         Y           sos St         1948         Caltrans 1981         stucco bouse         N           sos St         1949         Caltrans 1981         mode story tract house         N <td>330 West Lewelling Blvd.</td> <td>1910</td> <td></td> <td>one story house</td> <td>4 Corners</td> <td>z</td> <td>altered. commercial use.</td>	330 West Lewelling Blvd.	1910		one story house	4 Corners	z	altered. commercial use.
elling         1920         Stucco Craftsman         4 Conners         P           St         1916         Caltrans 1981         Craftsman Bungalow         Haywards Park         N           St         1890         one story house on         Haywards Park         P/N           St         1890         noe story house on         Haywards Park         N           St         1890         one story house         Haywards Park         N           St         1890         one story house         Haywards Park         P           St         1890         Caltrans 1981         One story house         Haywards Park         P           St         1890         Caltrans 1981         One story house         Haywards Park         P           St         1920         Caltrans 1981         one story stucco         N         N           sos St         1948         Caltrans 1981         one story tract house         N         N           <	340 West Lewelling Blvd.	1920		Craftsman Bungalow	4 Comers	۵۰	windows replaced.
St         1916         Caltrans 1981         Craftsman Bungalow         Haywards Park Homesteads         N           St         1890         one story house on Haywards Park high basement Homesteads         Homesteads         N           St         1890         one story house on Haywards Park homesteads         Homesteads         N           St         1890         one story house on Haywards Park homesteads         P           St         1890         one story house Haywards Park homesteads         P           St         1890         one story house Haywards Park homesteads         P           St         1890         one story house Haywards Park homesteads         P           St         1890         Cueen Anne cottage Haywards Park homesteads         P           St         1890         Cueen Anne cottage Haywards Park homesteads         P           St         1890         Caltrans 1981         One story house Homesteads         N           St         1920         Caltrans 1981         One story house Homesteads         N           St         1940         Caltrans 1981         One story tract house         N           St         1949         Caltrans 1981         One story tract house         N           Ave.         1920	418 West Lewelling Blvd.	1920		Stucco Craftsman Bungalow	4 Corners	۵	altered. commercial use.
St         1890         one story house on high basement high basement high basement house on high basement house on high basement house basement house basement house basement house basement house basement house howards Park house basement bassement basement basement basement basement basement basement bas	20874 Locust St	1916	Caltrans 1981	Craftsman Bungalow	Haywards Park Homesteads	z	altered
St         1890?         one story house on high basement house         Haywards Park house high basement housesteads         I Haywards Park house housesteads         I Haywards Park houseshows         I Homesteads         I Housesteads         I Houses	*21301 Locust St	1890		one story house on high basement	Haywards Park Homesteads	P/N	*Address approx., none posted. altered
St         1890         one story house         Haywards Park Homesteads         P           St         1890         one story house         Haywards Park Homesteads         P           St         1890         one story house         Haywards Park Homesteads         P           St         1940         one story house         Haywards Park Homesteads         P           St         1890         Queen Anne cottage         Haywards Park Homesteads         Y           Nos St.         1920         Craftsman Bungalow         Homesteads         N           Nos St.         1920         Caltrans 1981         one story house         N           Nos St.         1948         Caltrans 1981         modern house         N           Ave.         1920         cccentric         N         N           Ave.         1920         ccentric         N         N           Ave.         1920	*21315 Locust St	1890?		one story house on high basement	Haywards Park Homesteads	z	*Address approx., none posted. altered.
St         1890         one story house         Haywards Park Homesteads Homesteads         PNN           St         1940         one story house         Haywards Park Homesteads Homesteads         PN           St         1940         Queen Anne cottage Homesteads         Homesteads Homesteads         Y           St         1890         Queen Anne cottage Homesteads         Y         Y           Nos St.         1920         Craftsman Bungalow Homesteads         N         N           105 St.         1950         Caltrans 1981         one story house         P           105 St.         1950         Caltrans 1981         moden house         N           105 St.         1949         Caltrans 1981         moden house         N           Ave.         1920         Caltrans 1981         modenthouse         N           Ave.         1920         Caltrans 1981         modenthouse         N           Ave.         1920         Caltrans 1981         modenthouse         N           Ave.         1920         Caltrans 1981         Mediterranean Revival         N           Ave.         1920         "Queen Anne cottage"         N           Ave.         1890(?)         "Queen Anne cottage"         N </td <td>21408 Locust St</td> <td>1890</td> <td></td> <td>one story house</td> <td>Haywards Park Homesteads</td> <td>۵</td> <td></td>	21408 Locust St	1890		one story house	Haywards Park Homesteads	۵	
St         1890         one story house         Haywards Park Howeseads         P/N           St         1940         one story house         Haywards Park Howeseads         P           St         1890         Queen Anne cottage         Haywards Park Howeseads         Y           Nos St.         1920         Craftsman Bungalow         Homesteads         N           Nos St.         1910         one story house         P         N           Nos St.         1948         Caltrans 1981         note story stucco         N         N           Nos St.         1948         Caltrans 1981         modern house         N         N           es         1949         Caltrans 1981         modern house         N         N           Ave.         1920         Caltrans 1981         modern house         N         N           Ave.         1920         Caltrans 1981         Mediterranean Revival         N         P           Ave.         1890(7)         "Queen Anne cottage"         N         P           Ave.         1890(7)         "Queen Anne cottage"         P         P	21413 Locust St	1890		one story house	Haywards Park Homesteads	d	Windows altered.
St         1940         one story house         Haywards Park Homesteads         P           St         1890         Queen Anne cottage         Haywards Park Homesteads         Y           tos St.         1920         Craftsman Bungalow Homesteads         N         N           tos St.         1910         one story house         P         P           tos St.         1950         Caltrans 1981         one story stucco         N         N           tos St.         1948         Caltrans 1981         stucco house         N         N           cs         1949         Caltrans 1981         modern house         N         N           Ave.         1920         eccentric         P         P           Ave.         1920         Goltrans 1981         modern house         N         P           Ave.         1920         eccentric         P         P           Ave.         1890(7)         "Queen Anne cottage"         P         P           Ave.         1890(7)         One story houses         P         P         P	21415 Locust St	1890		one story house	Haywards Park Homesteads	NVA	altered.
St         1890         Queen Anne cottage         Haywards Park Homesteads         Y           nos St.         1920         Craftsman Bungalow         N           ios St.         1910         one story house         P           nos St.         1950         Caltrans 1981         one story stucco         N           nos St.         1948         Caltrans 1981         stucco house         N           nos St.         1975         Caltrans 1981         modern house         N           es         1949         Caltrans 1981         modern house         N           Ave.         1920         eccentric         P           Ave.         1980(7)         "Queen Anne cottage"         N           Ave.         1890(7)         "Queen Anne cottage"         N           Ave.         1890(7)         one story houses         P	21437 Locust St	1940		one story house	Haywards Park Homesteads	P.	
tos St.         1920         Craftsman Bungalow         N           tos St.         1910         one story house         P           tos St.         1950         Caltrans 1981         one story stucco         N           tos St.         1948         Caltrans 1981         modern house         N           tos St.         1975         Caltrans 1981         modern house         N           es         1949         Caltrans 1981         one story tract house         N           Ave.         1920         eccentric         P           Ave.         1920         "Oueen Anne cottage"         N           Ave.         1890(?)         "Oueen Anne cottage"         N           Ave.         Pones         P	21459 Locust St	1890		Queen Anne cottage	Haywards Park Homesteads	¥	TO THE PARTY OF TH
105 St.         1910         One story house         P           105 St.         1950         Caltrans 1981         one story stucco         N           105 St.         1948         Caltrans 1981         stucco house         N           105 St.         1975         Caltrans 1981         modern house         N           es         1949         Caltrans 1981         one story tract house         N           Ave.         1920         eccentric         P           Ave.         1920         "Queen Anne cottage"         N           Ave.         1890(?)         "Queen Anne cottage"         N           Ave.         P         P	16530 Los Banos St.	1920		Craftsman Bungalow		z	Windows altered, small wood residential structure at rear.
1950         Caltrans 1981         one story stucco         N           1958         Caltrans 1981         stucco house         N           1955         Caltrans 1981         modern house         N           1955         Caltrans 1981         one story tract house         N           Ave.         1920         eccentric         P           Ave.         1890(?)         "Queen Anne cottage"         N           Ave.         1890(?)         "Queen Anne cottage"         N           Ave.         P         P	16790 Los Banos St.	1910		one story house		<u>d</u>	
ros St.         1948         Caltrans 1981         stucco house         N           ros St.         1975         Caltrans 1981         modern house         N           res         1949         Caltrans 1981         one story tract house         N           Ave.         1920         Mediterranean Revival         P           Ave.         1890(?)         "Queen Anne cottage"         N           Ave.         1890(?)         "Queen Anne cottage"         N	17355 Los Banos St.	1950	Caltrans 1981	one story stucco		z	
es         1975         Caltrans 1981         modern house         N           es         1949         Caltrans 1981         one story tract house         N           Ave.         1920         eccentric         P           Ave.         Mediterranean Revival house         P           Ave.         1890(?)         "Queen Anne cottage"         N           Ave.         one story houses         P	17369 Los Banos St.	1948	Caltrans 1981	stucco house		z	
es         1949         Caltrans 1981         one story tract house         N           Ave.         1920         eccentric         P           Mediterranean Revival house         house house         N           Ave.         1890(?)         "Queen Anne cottage"         N           Ave.         p	17370 Los Banos St.	1975	Caltrans 1981	modern house		Z	
Ave.         1920         eccentric         P           Mediterranean Revival         house         Koueen Anne cottage"         N           Ave.         1890(?)         "Queen Anne cottage"         N           Ave.         one story houses         P	16985 Los Reyes Ave.	1949	Caltrans 1981	one story tract house		z	The second secon
Ave.1890(?)"Queen Anne cottage"None story housesP	18630 Lowell Ave.	1920		eccentric Mediterranean Revival house		<u>م</u>	THE STATE SHARE THE PROPERTY OF THE PROPERTY O
one story houses	18846 Lowell Ave.	1890(?)		"Queen Anne cottage"		Z	altered
	Marcella Street			one story houses		Ъ	land settlement pattern

٠.

							* Address some	Addicas applox.	anered.		altered			altered	Prairie Style features	welding shop, highway sign.	*Address annow nouse assets	altered.	The state of the s	altered, commercial and residential use.	further research required.	Rodgers Farm agricultural complex	altered.	*Address approx., none posted. highway	*Address approx., none posted	· · · · · · · · · · · · · · · · · · ·	poor condition	altered	windows replaced.	*Address approx., none posted	Prairie Style features	Craftsman features
	z	z į	Z	z	z	z	Z	2	ZZ		P/N	zz		Ъ	Ь	ď	Д.	ı	۵	P/N	2	2 24		Д	Ā		P/N	P/N	<u>م</u>	Д	P	P
									`						Meek Orchards	Meek Orchards	Meek Orchards		Meek Orchards	Meek Orchards									Meek Orchards	Meek Orchards	Meek Orchards	Meek Orchards
2100000000	house	hingalow	one ctorri house	one ctom house	the story nouse	oungalow	Period Revival house	one-story house	one-story house/	Workshop	one-story nouse	modern apartment	bidg.	one story house	one story house	small industrial	Art Deco commercial	building.	adobe house	commercial / residence	one-story house	agricultural complex		Streamline commercial	Mediterranean Revival	FUCE sub station	Craftsman Bungalow	Craftsman Bungalow	Spanish Colonial Revival house	Spanish Colonial Revival hungalou	one story stucco	ory stucco
Caltrans 1981	Caltrans 1981	Caltrans 1981	Caltrane 1981	Caltrans 1981	Caltrans 1001	Calualis 1701	Caltrans 1981		Caltrans 1981	Coltmans 1001	Caltrans 1981	Caltrans 1981									Caltrans 1981	Caltrans 1981										
1928	1928	1918	1928	1925	1922	1001	ca. 1921	1910	1920 -	1860	1945	1961	1000	1920	1920	1950	1940	,	unknown	1920	1949	1894		1940	1920	1020	0771	1920	1930	1925	1920	1920
20693 Marion St.	20695 Marion St.	20739 Marion St.	20743 Marion St.	20745 Marion St.	20781 Marion St.	*20785 Marion St	15000 Merce O.	13900 Mateo St.	1164 - 1176 Mattox   Rd.	1191 Mattox Rd.	1230 Mattox Rd.	1282 Mattox Rd.	15515 Manhert Ave	840 Madford A.	10355 Mactile 3 A	19530 Meekland Ave.	*22217 Meekland Av	*22310 Maciliand A.:	22313 INVERTIBING AV	22306 Meekland Ave.	16992 Melody Way	19100 - 19610 Mission Blud	*10501 Afficia	Blvd.	*20101 Mission Blvd.	1501 Mono Ave	1515 Mone Asso	21122 Minito Ave	21123 Montgomery Ave.	*21136 Montgomery Ave.	21239 Montgomery Ave.	21270 Montgomery

Δνφ		-	1.			
21308 Montgomery	1920		Craffeman Bungalau.	Marie Order	r	
Ave.			Cratisinal Dungalow	Meek Orchards	<u>т</u>	porch enclosed
21348 Montgomery Ave.	1920		Stucco Craftsman	Meek Orchards	Ь	
21370 Montgomery Ave.	1920		Stucco Craftsman Bungalow	Meek Orchards	Q.	windows replaced
21409 Montgomery Ave.	1920		Craftsman Bungalow	Meek Orchards	Ā	windows replaced
21451 Montgomery Ave.	1920		Craftsman Bungalow	Meek Orchards	<u>A</u>	some windows replaced
21469 Montgomery Ave.	1925		Period Revival house	Meek Orchards	Д	
Montgomery Ave.			Row of large street trees.	Meek Orchards	¥	West side of street.
*21336 Ocean View Dr.	1890		one story house	Haywards Park Homesteads	Q.	*Address approx., none posted. altered window opening.
21383 Ocean View Dr.	1915		two story house	Haywards Park Homesteads	Q,	some alterations. Craftsman features
21422 Ocean View Dr.	1915		Craftsman Bungalow	Haywards Park Homesteads	Ф	enclosed porch. Tankhouse.
*21424 Ocean View Dr.	1890		one story house	Haywards Park Homesteads	P	*Address approx., none posted. siding altered. Tankhouse.
21439 Ocean View Dr.	1890		Queen Anne Cottage	Haywards Park Homesteads	X	
1426 Paharo Ct.	1920		one story house		P	
1565 Plaza Dr.	1880		one story house		Ÿ	
21798 Princeton St.	1925		Period Revival house.	Meek Orchards	P	porch appears altered, small cottage at rear.
16005 Rochi Ct	1920		Craftsman "bungalow court"		۵	windows replaced. Merits further research.
St. James Ct.	1920		Street of similar Mediterranean Revival bungalows	Meek Orchards	¥	potential district? streetlight standards.
1069 Santa Ana St.	1955		postwar tract house		P/N	prototype of neighborhood
1148 Santa Ana St.	1955		postwar tract house		P	prototype of neighborhood
1740 Santa Cruz St.	1948	Caltrans 1981	two-story house		Z	Walking and the state of the st
1751 Santa Cruz St.	1950	Caltrans 1981	two-story house		Z	
17020 Santa Fe St.	1938	Caltrans 1981	one-story house		Z	4
17028 Santa Fe St.	1940	Caltrans 1981	one-story house		Z	

17281 Santa Fe St. 1946 17287 Santa Fe St. 1946 15536 Tracy St. 1000	Caltrans 1981 Caltrans 1981	house		ZZ	9
1890		Victorian cottage	4 Corners	Ž	possibly San Lorenzo Grove caretaker's house
1880		Gothic Revival house	4 Corners	Y	some alterations.
1915		Shingle Style house	4 Corners	Y	*Address approx., none posted
18/5		church	4 Corners	Y	large addition. originally Christian Union Society Church, now First Southern
1890		Oueen Anne cottage	4 Comerc		Dapust Church.
1890		one-story house with	4 Comers	T d.	
1910 / 1940		"bungalow court"	Meek Orchards	d.	Older cottage at rear (1910?).
1920		one-story house	Meek Orchande		
1900		one-story house	company to the	7	Laikulouse
1920		Stucco Craftsman Bungalow		, d	reduites futulet research.
1940		one story house		P/N	Tankhouse, second floor addition, alum.
1920		Craftsman Bungalow		۵	wildows.
1905		one story "classic box"		. A.	early garage.
1920		Craftsman Bungalow		d.	enclosed norch
1920		Craftsman Bungalow		Ъ	Tankhouse harn shed
1920		Craftsman Bungalow		Ь	north altered
1900		one story house		ď	
1920		Craftsman Bungalow		ď	
1900		one story house		۵	Diamond Temple, requires further research.  May have cultural significance
1890		one story house		Y/P	One room wide alim windows
1930		Period Revival house		Д	Section and and an analysis
1920		Craftsman Bungalow		А	
1925		Large Period Revival house		Y	1890 (?) саттаge house. large trees on site.
1920		Craftsman Bungalow		P/N	replacement windows often describ
1910		one story house		Ъ	LAIOU DAINE MINOME AND DOLLAR
1905		one story "Classic		1961	

		~		*****		····	*******			
										9
	-	-	<u></u>	•	-	-	<u> </u>	-	-	
	z	Z	z		Z	z	Z	Z	Z	Z
Box" house	Period Revival house	one-story house	Spanish Revival	house	one-story house					
	Caltrans 1981	Caltrans 1981	Caltrans 1981		Caltrans 1981	Caltrans 1981.				
	1937	1948	1938		1946	1946	1938	1948	1950	1952
	1450 - 172nd St	1455 - 172nd St	1460 - 172nd St		1461 - 172nd St	1478 - 172nd St	1498 - 172nd St	1525 - 173rd St	1595 - 173rd St	1990 - 173rd St

NATIONAL REGISTER CRITERIA



# II. THE NATIONAL REGISTER CRITERIA FOR EVALUATION

### CRITERIA FOR EVALUATION<sup>3</sup>

The quality of significance in American history, architecture, archeology, engineering, and culture is present in districts, sites, buildings, structures, and objects that possess integrity of location, design, setting, materials, workmanship, feeling, and association, and:

- That are associated with events that have made a significant contribution to the broad patterns of our history; or
- That are associated with the lives of persons significant in our past;
- That embody the distinctive characteristics of a type, period, or method of construction, or that represent the work of a master, or that possess high artistic values, or that represent a significant and distinguishable entity whose components may lack individual distinction; or
- That have yielded, or may be likely to yield, information important in prehistory or history.

#### CRITERIA CONSIDERATIONS

Ordinarily cemeteries, birthplaces, or graves of historical figures, properties owned by religious institutions or used for religious purposes, structures that have been moved from their original locations, reconstructed historic buildings, properties primarily commemorative in nature, and properties that have achieved significance within the past 50 years shall not be considered eligible for the National Register. However, such properties will qualify if they are integral parts of districts that do meet the criteria or if they fall within the following categories:

- A religious property deriving primary significance from architectural or artistic distinction or historical importance; or
- A building or structure removed from its original location but which is significant primarily for architectural value, or which is the surviving structure most importantly associated with a historic person or event; or

- A birthplace or grave of a historical figure of outstanding importance if there is no appropriate site or building directly associated with his productive life; or
- A cemetery which derives its primary significance from graves of persons of transcendent importance, from age, from distinctive design features, or from association with historic events; or
- A reconstructed building when accurately executed in a suitable environment and presented in a dignified manner as part of a restoration master plan, and when no other building or structure with the same association has survived; or
- A property primarily commemorative in intent if design, age, tradition, or symbolic value has invested it with its own exceptional significance; or
- A property achieving significance within the past 50 years if it is of exceptional importance.

<sup>&</sup>lt;sup>3</sup>The Criteria for Evaluation are found in the Code of Federal Regulations, Title 36, Part 60, and are reprinted here in full.

	Company of the second	• .
	f : : : : : : : : : : : : : : : : : : :	
•	S	
	1	
		7
	Victoria de la companya de la compan	
	1 2 3 3 4 4 4 4 4 4 4 4 4 4 4 4 4 4 4 4 4	
	:	
	\ \ !	
	*	and the second of the second o
	; ; ;	
	¥	
		September on the section of the sect
		deservation of the program of
	1 2	Matternature

BASIN RESEARCH REPORT

				E. Martin company
				0.000
٠				Zaram sakan s
•				
				topic (QCC) construction of construction
			,	er en der seld fan lighaned
	•			ette reterre per opposition
				er til forste forste som forste s



October 9, 1997



1933 DAVIS STREET SUITE 210 SAN LEANDRO, CA 94577 VOICE (510) 430-8441 FAX (510) 430-8443

Ms. Mary Hardy Siegel & Strain Architects 1295 59th Street Emeryville, CA 94608

RE:

Cultural Resources Literature and Records Review Proposed Alameda County Redevelopment Study Area Unincorporated Areas Adjacent to and Small Portions of the Cities of San Leandro and Hayward, Alameda County

Dear Ms. Hardy,

Please let this letter stand as our cultural resources assessment report for the Proposed Redevelopment Study Area located in unincorporated areas adjacent to and including small portions of the Cities of San Leandro and Hayward, Alameda County, California.

This assessment was requested as part of a preliminary survey of cultural resources within the Ashland and Cherryland Districts of Alameda. This report provides the results of a records search, a limited review of pertinent literature, and appropriate management recommendations. An archaeological field survey and architectural review of the buildings and other structures in the project area was not undertaken by BASIN.

#### PROJECT LOCATION AND DESCRIPTION

The irregularly shaped study area is bounded by 159th Avenue on the northeast, Interstate Highway 580 (MacArthur Freeway), the State Route 238/Interstate Highway 580 Interchange and Foothill Boulevard on the east, by 14th Street expanding as far west as the City of San Leandro city limits just west of Hesperian Boulevard, and along San Lorenzo Creek east to along the BART/rail road tracks to as far south as A Street, City of Hayward (Siegel and Strain Architects 1997).

The study area includes small portions of the City of San Leandro and Hayward and the unincorporated areas between the two cities known as Ashland, San Lorenzo, and Cherryland (T 3S, R 2W, United States Geological Survey [hereafter USGS], Hayward, Calif.[ornia], and San Leandro, Calif.[ornia]7.5' quadrangle topographic map, 1980 unsectioned) [Figs. 1-2].

#### RESEARCH SOURCES CONSULTED AND RECORDS SEARCH RESULTS

A prehistoric and historic site record and literature search was conducted by the California Historical Resources File System, Northwest Information Center, Sonoma State University, Rohnert Park (CHRFS/NWIC File No. 97-379 and 97-401). Reference material from the Bancroft Library, University of California, Berkeley and Basin Research Associates, San

Leandro was also consulted.1

One prehistoric archaeological site, CA-Ala-6, has been recorded along San Lorenzo Creek within the study area (Nelson 1909, ca. 1910a-b).

Ten cultural resources compliance reports include the study area or are adjacent to the study area (Holman and Chavez 1976; Banks and Fredrickson 1977; Environmental Science Associates, Inc. (ESA) 1977; Charles Hall Page & Associates, Inc. 1977a-b; Watts and Mayfield 198; Weigel 1984; Fitzgerald 1986; Baker and Shoup 1989; and, Dowdall 1992).

Only one architectural resource has been identified as significant based on national, state or local<sup>2</sup> criteria. The Meek Mansion and Carriage House located at 240 Hampton Road, Hayward is listed on the National Register of Historic Places (CAL/OHP v.d.c; USNPS 1997) and is also listed on the California Inventory of Historic Resources (CAL/OHP 1976:33, 223). Information concerning the five properties located in the study area on the State of California Historic Properties Directory (CAL/OHP v.d.c) are presented in the Findings and Attachments:List 1.

#### NATIVE AMERICAN RESOURCES PREHISTORIC

The study area which includes San Lorenzo Creek is in an area of "extreme" and "moderate" sensitivity for archaeological resources (Quaternary Research Group 1976).

One prehistoric site, CA-Ala-6, has been recorded within the study area. This site was located along San Lorenzo Creek to the west of the Southern Pacific Railroad (SPRR) tracks by Nelson (1909, 1910a) although current records place it at the SPRR tracks (CHRIS/NWIC File No. 97-397 and 97-401). The site was identified as a former village site and listed as a mound "disappeared" by Nelson (909, 1910a-b). No additional information is available on the current status of the resource.

#### **ETHNOGRAPHIC**

The project parcel is situated within the territory of the *Chochenyo* tribelet of the Costanoan Indians (also known as the *Ohlone*; Levy 1978:485; Galvan 1967/68; Margolin 1978). The closest known tribelet settlement *lisyan* was located south of San Lorenzo Creek (Levy 1978:485, Fig. 1, #5). The exact location of this settlement is not known and Kroeber (1925:465) does not illustrate any villages/settlements within the study area.

Current research by Milliken (1995:228, Map 4) places the Hayward and Castro Valley areas and San Lorenzo watershed within the *Yrgin* tribal area who seem to have been of the same group as the *Jalquin*.

Historic accounts of the distribution of the tribelets and villages in the 1770s-1790s<sup>3</sup> suggest that

Specialized listings consulted include the National Register of Historic Places (American Association for State and Local History, National Park Service and National Conference of State Historic Preservation Officers (AASLH/NPS/NCSHPO 1991); United States National Park Service (USNPS 1997); California Historical Landmarks (CAL/OHP 1990b) and updates (CAL/OHP v.d.a-c, 1990a, 1991-1997); the California History Plan (CAL/OHP 1973b); California Inventory of Historic Resources (CAL/OHP 1976); Five Views: An Ethnic Sites Survey for California (CAL/OHP 1988); and, Historic Civil Engineering Landmarks of San Francisco and Northern California (American Society of Civil Engineers 1977). For the most part, local inventories, lists, and historic maps have not been consulted for this report but will be reviewed by Ms. Mary Hard, Siegel & Strain Architects.

<sup>2.</sup> Only the San Leandro General Plan list was consulted for this initial study (San Leandro 1989:IV-67-69, Fig. IV-5).

the Native Americans may have had not only a village site along San Lorenzo Creek, but also temporary camps in the study area. The Christian village of *R. de San Lorenzo* (presumably along San Lorenzo Creek) is illustrated on a topographic map of the Mission San Jose (Bennyhoff 1977:166-167; Maps 4a-b).<sup>4</sup>

#### HISTORIC ERA RESOURCES HISPANIC PERIOD

San Lorenzo Creek was viewed by Father Juan Crespi during the Pedro Fages expedition in 1772 and later in 1775/1776 by Father Pedro Font of the Juan Bautista de Anza expedition<sup>5</sup> (Gudde 1969:288; Mosier and Mosier 1986:78).

During the Mexican Period the project was situated within three ranchos, Rancho San Leandro, Rancho San Lorenzo (Soto), and Rancho San Lorenzo (Castro) (Hendry and Bowman 1940:597-607; Beck and Haase 1974:#30).

The San Leandro Indian Adobe Rancheria Building site dating to 1837 was located in the northern part of the study area.<sup>6</sup> This structure was located "... on top of the small hill 200 feet west of Foothill Boulevard between 155th and 159th Streets..." overlapping the boundary line between Rancho San Leandro and San Lorenzo (Castro) (Hendry and Bowman 1940:600). This adobe house appears to have been built by Jose de Jesus Vallejo, administrator of the Mission San Jose (now located within the City of Fremont) (Hendry and Bowman 1940:601).

The remainder of the adobe dwellings associated with the ranchos were situated north and south of the study area (Hendry and Bowman 1940:Alameda County map).

#### AMERICAN PERIOD

An extensive review of sources was not undertaken for this literature and records review. No American era archaeological sites have been recorded in or adjacent to the study area (CHRIS/NWIC File No. 97-397 and 97-401) although a number of potential resources have been identified.<sup>7</sup>

The 1859 plat of *Rancho San Leandro* (Croze 1859) suggests that "Wood's House", another house, the San Lorenzo House, and a barn were located on the north side of San Lorenzo Creek in the study area.

- 3. For example, Crespi in 1772 describes five villages before reaching San Lorenzo Creek (Brown 1994;2, Fig. 1.1., 12-13).
- 4. This Christian village may conform to CA-Ala-6 observed by Nelson (1909b) along San Lorenzo Creek and/or the tribelet settlement of *lisyan* located to the south of San Lorenzo Creek (Levy 1978:485, Fig. 1, #5). Alternatively, this village could have been associated with the San Leandro Indian Adobe Rancheria Building site dating to 1837 located in the northern part of the study area (Hendry and Bowman 1940:600). See the Hispanic Period for additional information.
- 5. The De Anza Expedition site of March 31, 1776 is located/commemorated at Root Park, north of San Leandro Creek in San Leandro to the north of the study area (Stuart 1951:44; San Leandro 1989:IV-67, 69, #1 as 1775).
- 6. This structure appears to have been the "small rancheria" located near San Leandro (Fredrickson with others 1977:VII-103 after Bowman 1958).
- 7. Both early San Leandro and Hayward were located some distance from the study area. San Leandro was laid out in 1855 along San Leandro Creek, north of the study area. Hayward was founded in 1854 and located some distance to the south of the study area (Gudde 1979:136-137, 288; Mosier and Mosier 1986:77-78).

San Lorenzo, known in 1852 as "Squattersville", consisted of many small tracts along the banks of San Lorenzo Creek between Mission Boulevard and Hesperian Boulevard. The road which linked San Lorenzo to San Leandro on the north or Mission San Jose on the south passed through the area (Higley 1857; Mosier and Mosier 1986:83; Thompson and West 1878:24-25; Wood 1883:452). This location is situated inside the study area.

San Lorenzo by 1878 occupied the north side of San Lorenzo Creek within a triangular area bounded, for the most part, by Telegraph Road (present-day Hesperian Boulevard) on the west and the SPRR tracks on the east below the railroad depot. At this time, the town of San Lorenzo was sufficiently populated to warrant a separate illustration in the 1878 Thompson and West Atlas (Thompson and West 1878:121).8 This area is now located in the Ashland area west of the SPRR tracks (formerly Central Pacific Railroad) in the study area.

Cherryland is an unincorporated area in the vicinity of Cherry Way on the south side of San Lorenzo Creek between Hayward and San Leandro. The former William Meek cherry orchards were subdivided in 1920 (Mosier and Mosier 1986:22). As a result, most of the properties in this area probably date from 1920 onward.

Ashland is an unincorporated area in the vicinity of Ashland Avenue located north of San Lorenzo Creek between Hayward and San Leandro. This area was primarily developed in the 1940s (Mosier and Mosier 1986:13). As a result, most of the properties in this area probably date from 1940 onward although there are many turn of the century house in this area on Ashland Avenue, Elgin Street, Kent Avenue and Delano Street.

#### **FINDINGS**

The study area is moderate to highly sensitive in regard to cultural resources associated with the Prehistoric, Hispanic and American Periods. This conclusion is based on a review of pertinent records, maps and other documents.

One prehistoric site (CA-Ala-6) has been recorded along San Lorenzo Creek. The Costanoan Indian *Chochenyo* tribelet settlement known as *lisyan* was located south of San Lorenzo Creek, but the exact location is not known although CA-Ala-6 may be linked to it. In addition, the location of the Christian village of *R. de San Lorenzo*, as illustrated on a 1824 Mission San Jose map, is also unknown. This site could be associated with CA-Ala-6, the *Chochenyo* tribelet settlement known as *lisyan* or even the San Leandro Indian Adobe Rancheria Building site of ca. 1837. The rancheria building was situated in the northern part of the study area "... on top of the small hill 200 feet west of Foothill Boulevard between 155th and 159th Streets." No current information is available on any of these resources.

No American era archaeological sites have been recorded in or adjacent to the study area, but may exist. These include "Wood's House", another House, the San Lorenzo House, and a barn located on the north side of San Lorenzo Creek dating to 1859. Resources dating to the ca. 1870s and associated with the original location of San Lorenzo may also be present in the study area as by 1878, San Lorenzo had been relocated to the north side of San Lorenzo Creek within a triangular area bounded, for the most part, by Telegraph Road (present-day Hesperian Boulevard) on the west and the railroad tracks on the east below the railroad depot in the study area. This area includes the San Lorenzo Pioneer Cemetery situated on the east side of Hesperian Boulevard south of State Route 238. This cemetery, also known as the San Lorenzo Cemetery, is a State of California *Point of Historical Interest* (CAL/OHP 1976:156, 224;

<sup>8.</sup> The still extant San Lorenzo Pioneer Cemetery located west of Hesperian Boulevard just south of Route 238 was present by 1878 (Thompson and West 1878:121; USGS San Leandro 1980). Cemetery name provided by the Hayward Area Historical Society Museum, personal communication 9/10/97).

#### CAL/OHP v.d.c:188).

Historic properties which appear on the State of California Historic Properties Directory (CAL/OHP v.d.c). within the study area are listed in Attachments:List 1. Five properties on the Historic Properties Directory are within the study area<sup>9</sup> and another 12 require a field check to determine if they are present. In addition, an "Old Hotel", built ca. 1850 and still standing in 1966 at Hesperian Boulevard and the San Lorenzo Creek Bridge in San Lorenzo is also listed on the California Inventory of Historic Resources (CAL/OHP 1976:147, 224), but is not included in the Historic Properties Directory (CAL/OHP v.d.c). The exact location of this resource is not known and it may be situated in or adjacent to the study area.

Only one architectural resource has been identified as significant based on national, state or local or criteria. The Meek Mansion and Carriage House, 240 Hampton Road, Hayward is listed on the National Register of Historic Places (CAL/OHP v.d.c; USNPS 1997) and is also listed on the California Inventory of Historic Resources (CAL/OHP 1976:33, 223). The associated Meek Estate/Park has a separate listing in the Historic Properties Directory as a State of California Point of Historical interest (CAL/OHP v.d.c:49). In addition, a Laurel or Bay Tree located at 9 Lewelling Boulevard, San Lorenzo has been identified as eligible for a local listing only on the Historic Properties Directory. The San Lorenzo Camp Site, situated on San Lorenzo Creek at Mattox Road, has not been evaluated.

Additional historic or architecturally significant sites, structures, landmarks, or points of interest may be identified within the study area as part of a field review.

#### MANAGEMENT RECOMMENDATIONS

This report has reviewed the results of an archival and literature search of commonly available research resources for the study area. The completion of a more intensive background study, an archaeological field review of the currently reported site locations and an architectural inventory of the study area is recommended or individual assessments of specific areas that may be impacted by proposed project development area recommended. Subsurface evidence of significant prehistoric or historic cultural deposits<sup>11</sup> is not expected due to the intensive

- 9. This total includes the San Lorenzo Pioneer Cemetery.
- Only the San Leandro General Plan list was consulted for this initial study (San Leandro 1989:IV-67-69, Fig. IV-5).
- 11. Significant prehistoric cultural resources are defined as human burials, features or other clusterings of finds made, modified or used by Native American peoples in the past. The prehistoric and protohistoric indicators of prior cultural occupation by Native Americans include artifacts and human bone, as well as soil discoloration, shell, animal bone, sandstone cobbles, ashy areas, and baked or vitrified clays. Prehistoric materials may include:
  - a. Human bone either isolated or intact burials.
  - b. Habitation (occupation or ceremonial structures as interpreted from rock rings/features, distinct ground depressions, differences in compaction (e.g., house floors).
  - c. Artifacts including chipped stone objects such as projectile points and bifaces; groundstone artifacts such as manos, metates, mortars, pestles, grinding stones, pitted hammerstones; and, shell and bone artifacts including ornaments and beads.
  - Various features and samples including hearths (fire-cracked rock; baked and vitrified clay), artifact caches, faunal and shellfish remains (which permit dietary reconstruction), distinctive changes in soil stratigraphy indicative of prehistoric activities.
  - e. Isolated artifacts

Historic cultural materials may include finds from the late 19th through early 20th centuries. Objects and features associated with the Historic Period can include:

urbanization which has occurred in the area.

In general, it is recommended that if any significant cultural materials are exposed or discovered during either site preparation or subsurface construction activities, operations should stop within 25 feet of the find and a qualified professional archaeologist contacted for evaluation and further recommendations. Potential recommendations could include evaluation, collection, recordation, and analysis of any significant cultural materials followed by a professional report.

If I can provide any additional information or be of further service please don't hesitate to contact me. Thank you for retaining our firm for the project.

Sincerely yours, BASIN RESEARCH ASSOCIATES, INC.

Colin I. Busby Principal

CIB/d Enclosures

#### REFERENCES CITED AND CONSULTED

American Association for State and Local History, National Park Service and National

Conference of State Historic Preservation Officers (AASLH/NPS/NCSHPO)

1991 National Register of Historic Places 1966-1991: Cumulative List Through June

30, 1991. American Association for State and Local History, Nashville,

Tennessee.

American Society of Civil Engineers, San Francisco (ASCE)

1977 Historic Civil Engineering Landmarks of San Francisco and Northern

California. The History and Heritage Committee, San Francisco Section,

American Society of Civil Engineers. Pacific Gas and Electric Company.

Anonymous

m.s. Plano de la Mision de San Jose, 1824. Map on file, Bancroft Library,

University of California, Berkeley.

a. Structural remains or portions of foundations (bricks, cobbles/boulders, stacked field stone, postholes, etc.).

b. Trash pits, privies, wells and associated artifacts.

c. Isolated artifacts or isolated clusters of manufactured artifacts (e.g., glass bottles, metal cans, manufactured wood items, etc.).

d. Human remains.

In addition, cultural materials including both artifacts and structures that can be attributed to Hispanic, Asian and other ethnic or racial groups are potentially significant. Such features or clusters of artifacts and samples include remains of structures, trash pits, and privies.

1807-27 Libro de Patentes y de Inventario Perteneciente a la Mision de San Jose en la Nueva California. MS on file, Bancroft Library, University of California, Berkeley (after Findlay et al. 1982).

Baker, S. and L.H. Shoup

Technical Report: Cultural Resources BART Dublin/Pleasanton Extension Project. MS on file, S-11161, California Archaeological Site Inventory, Rohnert Park.

Banks, P. and D.A. Fredrickson

An Archaeological Investigation of Project #3, Zone 5 and Zone 6 of the Alameda County Flood Control and Water Conservation District. MS on file, S-814, California Archaeological Site Inventory, Rohnert Park.

Beck, W.A. and Y.D. Haase

Historical Atlas of California (Third printing). University of Oklahoma Press, Norman.

Bennyhoff, J.A.

Ethnogeography of the Plains Miwok. Center for Archaeological Research at Davis Publication 5.

Bowman, J.N.

The Resident Neophytes of the California Missions. Historical Society of Southern California Quarterly.

Brown, Alan K.

The European Contact of 1772 and some later Documentation. In The Ohlone Past and Present: Native Americans of the San Francisco Bay Region, pp. 1-42, compiled and edited by Lowell John Bean. Ballena Press Anthropological Papers 42, Menlo Park.

California (State of), Department of Parks and Recreation, Office of Historic Preservation (CAL/OHP)

v.d.a California Historical Landmarks. California Department of Parks and Recreation, Office of Historic Preservation, Sacramento (consulted by the Northwest Information Center of the Historical Resources File System, Sonoma State University, Rohnert Park).

v.d.b Point of Historical Interest Log. State of California Office of Historic Preservation, Sacramento (consulted by the Northwest Information Center of the Historical Resources File System, Sonoma State University, Rohnert Park).

v.d.c Historic Properties Directory (dated 7/02/97). Office of Historic Preservation, Department of Parks and Recreation, Sacramento.

1973a The California History Plan, Volume One - Comprehensive Preservation Program. State of California, The Resources Agency, Department of Parks and Recreation, Sacramento.

The California History Plan, Volume Two - Inventory of Historic Features. State of California, The Resources Agency, Department of Parks and Recreation, Sacramento.

-	·
1975	California Historical Landmarks. Resources Agency, Department of Parks and Recreation, Sacramento.
1976	California Inventory of Historic Resources. Resources Agency, Department of Parks and Recreation, Sacramento.
1988	Five Views: An Ethnic Sites Survey for California. State of California, The Resources Agency, Department of Parks and Recreation, Sacramento.
1990a	Minutes of the State Historical Resources Commission. November 2, 1990. Including Appendix B. Listing of Properties on the National Register of Historic Places, California Registered Historical Landmarks and California Point of Historical Interest for 1990. Copy on file, Basin Research Associates, San Leandro.
1990ь	California Historical Landmarks. Office of Historic Preservation, Department of Parks and Recreation, Sacramento.
1991	Minutes of the State Historical Resource Commission. Copy on file, Basin Research Associates, San Leandro.
1992	1992 Annual Report of the State Historical Resources Commission. Copy on file, Basin Research Associates, San Leandro.
1993-1997	Agenda and Minutes of the Quarterly Meeting of the State Historical Resource Commission. Copy on file, Basin Research Associates, San Leandro.
Charles Hall Pag 1977a	We & Associates, Inc. Historic Property Survey Report for "A" Street from Montgomery Street to Hesperian Boulevard, City of Hayward, Alameda County, California. FAU M- A008. City of Hayward Projects 46 136 and 46 149. MS on file, S-14558, California Archaeological Site Inventory, Rohnert Park.
1977b	Historical Significance, A Supplement: Properties in the Proposed "A" Street Project Area, Hayward, California. MS on file, S-12924, California Archaeological Site Inventory, Rohnert Park.
Croze, John La 1858-1863	Plat of the Rancho San Lorenzo finally confirmed to Barbara Soto et al. Surveyed under Instructions from the U.S. Surveyor General by John La Croze, Deputy Surveyor, October 1858 and April 1863. On file, #132, California State Office, Bureau of Land Management, Sacramento.
1859	Plat of the Rancho San Leandro finally confirmed to Jose Joaquin Estudillo. Surveyed under Instructions from the U.S. Surveyor General by John La Croze, Deputy Surveyor in August 1859. On file, #131, California State Office, Bureau of Land Management, Sacramento.
Dowdall Kather	ine

Dowdall, Katherine 1992 A

Addendum Number 4. Negative Archaeological Survey Report Route 238, Post Mile 9.3/14.2. MS on file, S-13610, California Archaeological Site Inventory, Rohnert Park.

Environmental Science Associates, Inc. (ESA)

Historical Inventory Study Report "A" Street Widening and Grade Separation, City of Hayward, Alameda County, California Projects FAU M-6109, 46-136,

46-149. MS on file, S-12923, California Archaeological Site Inventory,

Rohnert Park.

Fitzgerald, Richard T.

Negative Archaeological Survey Report Route 238, Post Mile 9.3/14.7. MS on file, S-12987, California Archaeological Site Inventory, Rohnert Park.

Fredrickson, D.A. with others

A Summary of Knowledge of the Central and Northern California Coastal Zone and Offshore Areas. Vol. III Socioeconomic Conditions, Chapter 7. MS on file, S-848, California Archaeological Site Inventory, Rohnert Park.

Galvan, P. Michael 1967/68 People of the West, The Ohlone Story. Indian Historian 1(2):9-13.

Gudde, Erwin G.

1969 California Place Names: The Origin and Etymology of Current Geographical Names (Third edition revised and enlarged, Second printing). University of California Press, Berkeley.

Hart, J.D.
1978 A Companion to California. Oxford University Press, New York.

Hendry, G.W. and J.N. Bowman 1940 The Spanish and M

The Spanish and Mexican Adobe and Other Buildings in the Nine San Francisco Bay Counties, 1776 to about 1850. MS on file, Bancroft Library, University of California Parkelland

University of California, Berkeley.

Higley, H.A.

Official Map of the County of Alameda California. Surveyed and compiled by Order of the Board of Supervisors. Horace A. Higley. Britton and Rey, San Francisco.

Holman, Miley Paul and David Chavez

An Archaeological Reconnaissance of the Proposed Pipeline Routing Changes along the Dublin Canyon to San Lorenzo Portion of the Livermore-Amador Valley Waste Water Treatment Project, Alameda County, California. MS on file, S-914, California Archaeological Site Inventory, Rohnert Park.

Kroeber, A.L.
1925 Handbook of the Indians of California. Bureau of American Ethnology
Bulletin 78. Government Printing Office, Washington, D.C.

Levy, R.
1978
Costanoan. In *California*, edited by R.F. Heizer, Volume 8. Handbook of North American Indians, W.G. Sturtevant, general editor, pp. 485-497. Smithsonian Institution, Washington, D.C.

Margolin, M.
1978 The Ohlone Way: Indian Life in the San Francisco - Monterey Bay Area.
Heyday Books, Berkeley.

Milliken, R.T.

1995

A Time of Little Choice: The Disintegration of Tribal Culture in the San Francisco Bay Area 1769-1810. Ballena Press Anthropological Papers No. 43.

Mosier, P. and D. Mosier

1986

Alameda County Place Names. Mines Road Books, Fremont, California.

Nelson, Nels C.

1909

Shellmounds of the San Francisco Bay Region. University of California Publications in American Archaeology and Ethnology 7(4).

ca. 1910a

"Site location map for Nelson's San Francisco Bay region (ca. 1910)."

Manuscript Map in University of California Archaeological Survey Files (as cited in Reports of the University of California Archaeological Survey 75:83).

ca. 1910b

Site Record Form, CA-Ala-6. On file, California Archaeological Site Inventory, Rohnert Park. (Nelson survey ca. 1910, site form by Pilling).

**Ouaternary Research Group** 

1976

Archaeology in Alameda County: A Handbook for Planners [written and designed by D.P. Miller]. Alameda County Planning Department, Hayward.

San Leandro (City of)

1989

San Leandro General Plan. Adopted March 20, 1989. Prepared by the Community Development Department, Planning Division.

Siegel and Strain Architects

1997

Background Information for the Proposed Redevelopment Study Area - Unincorporated Areas and Portions of the Cities of San Leandro and Hayward, Alameda County Alameda County, California. On file, Basin Research Associates, San Leandro.

Stuart, Reginald

1951

San Leandro . . . a History. First Methodist Church, San Leandro.

Thompson and West

1878

Official Historical Atlas Map of Alameda County, California. Thompson and West, Oakland (reprinted by Valley Publishers, Fresno, 1976).

United States Department of Interior, Geological Survey (USGS)

1980

Hayward, Calif. [Quadrangle]. Topographic, 7.5 minute series. United States Geological Survey, Menlo Park (1959 photorevised).

1980

San Leandro, Calif. [Quadrangle]. Topographic, 7.5 minute series. United States Geological Survey, Menlo Park (1959 photorevised).

United States Department of the Interior, National Register of Historic Places, National Park Service (USNPS)

1997

National Register of Historic Places Index by Property Location. Properties in California, listed determined, and pending. Copy on file, Basin Research Associates, San Leandro (with updates by the Historical Resources Files System, Northwest Information Center, Sonoma State University).

Watts, Diane C. and David W. Mayfield

1981

Archaeological Survey Report 04-Ala-580 29.6/R31.7 Proposed Modification of Interstate 580 to an Eight Lane Freeway in Castro Valley, Alameda County 0415 - 410911. MS on file, S-2809, California Archaeological Site Inventory, Rohnert Park.

Weigel, Lawrence E.

1984

Negative Archaeological Survey Report Route 17/238, ALA 23 15.9/16.7 ALA 17 20.9/20.7. [Alameda County, California.] MS on file, 6603, California Archaeological Site Inventory, Rohnert Park.

Wood, M.W.

1883

History of Alameda County, California. M.W. Wood, Oakland. Holmes Book Company, Oakland (1969 reprint).

#### **Abbreviations**

n.d. no date

v.d. various dates

N.P. no publisher noted

n.p. no place of publisher noted

S- reports on file, California Historical Resources Information System, Northwest Information Center, Sonoma State University Rohnert Park.

	E Common de la common
	Special grown is
•	
	X
	!

#### **ATTACHMENTS**

#### **FIGURES**

FIGURE 1 GENERAL PROJECT LOCATION

FIGURE 2 STUDY AREA LOCATION (USGS San Leandro and Hayward, Calif. 1980)

#### LISTS

LIST 1 CALIFORNIA HISTORIC PROPERTY DIRECTORY
Cultural Resources In Study Area



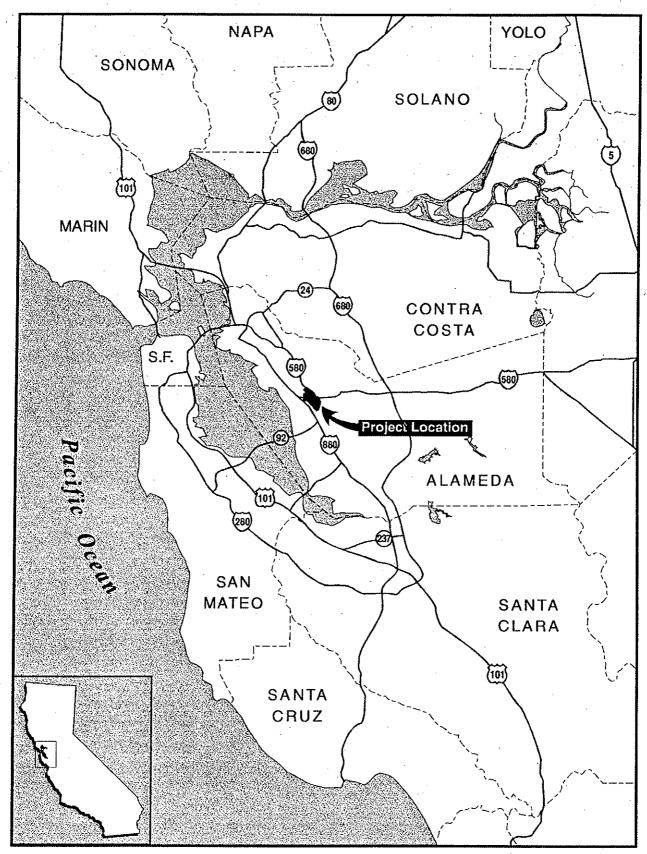


Figure 1: General Project Location

• ,

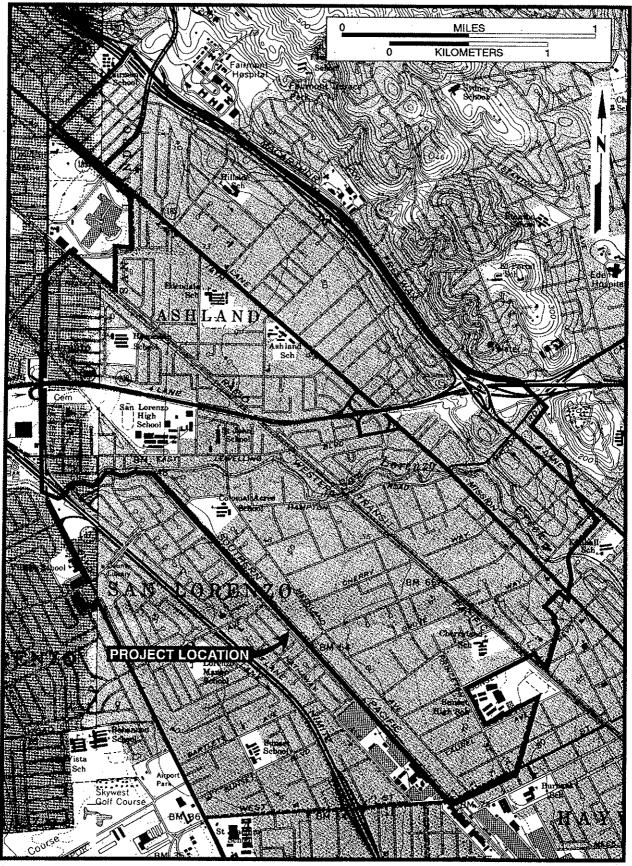


Figure 2: Project Location (USGS San Leandro, Calif. 1973 and Hayward, Calif. 1980)

				·	* The second sec
					What in the said
			/		***************************************
•					×
					Section of the sectio
					6 to 10 to 1
				·	
					James mass J.
					0.000
	,				
					\$ \$ \$ \$ \$

## LIST 1 CALIFORNIA HISTORIC PROPERTY DIRECTORY Cultural Resources in Study Area

CHERRYLAND AND ASHLAND ADDRESSES	DESCRIPTION	EVALUATION STATUS (Historic Properties Directory)
Appear To Be Within Study Area		(Historic Properties Directory)
Hesperian Blvd.	San Lorenzo Cemetery	Code 7L - evaluated for register
(E side, S of Route 238)	(San Lorenzo Pioneer Cemetery)	other than the National Register; Pt of Historical Interest ALA-021
9 Lewelling Blvd.	Laurel or Bay Tree	Code 5S - eligible for local listing only
Boston Road	Meek Estate/Park	Code 7L - Pt of Historical Interest ALA-024
240 Hampton Road	Meek Mansion and Carriage House	Code 1S - listed in National Register as an individual property
Mattox Road	San Lorenzo Camp Site, San Lorenzo Creek	Code 7 - not evaluated
Possibly Within Study Area, But Require Field Verification		
State Route 185	Bridge 33-115 over San Leandro Creek; Route 185, P.M. 00582	Code 4S - may become eligible for National Register as a separate party Caltrans Category 5 - not eligible for the National Register
E. 14 <sup>th</sup> Street	San Leandro Plaza	Code 7L - Pt of Historical Interest ALA-008
1292 A Street		Code 6 Y determined ineligible for the National Register by consensus
1296 A Street		Code 6 Y
1328 A Street		Code 6 Y
1332 A Street '		Code 6 Y
1340 A Street		Code.6 Y
1349 A Street		Code 6 Y
1399 A Street	Old Hayward Tree, Laurel and Bay Tree	Code 6 – determined ineligible for National Register listing
Hesperian Ave [sic]	Eureka School Site	Code 6 – determined ineligible for National Register listing
Mission Blvd.	Guillermo Castro Plaza	Code 7J – received by OHP for evaluation or action but not yet evaluated
Mission Blvd.	Surveyors Tree/Spanish Era	Code 5S
Mission Blvd.	Rancho San Lorenzito (Francisco Soto)	Code 7
Mission Blvd.	Site of 1" Firehouse	Code 6

Sandan de contra
Selfs demonstrated
And the second s
General Strangers
reman pendem eksepprojeks kallade.
WAXARiimi Anii

## LIST 1, con't CALIFORNIA HISTORIC PROPERTY DIRECTORY Cultural Resources in Study Area

#### ABBREVIATIONS AND SOURCES:

OHP Office of Historic Preservation

California (State of), Department of Parks and Recreation, Office of Historic Preservation (CAL/OHP)

v.d.c

Historic Properties Directory. Office of Historic Preservation, Department of Parks and Recreation, Sacramento. On file, Northwest Information Center of the Historical Resources File System, Sonoma State University, Rohnert Park).

California, Department of Transportation [CALTRANS]

1987

DATABASE Print. Structures maintenance System - HSSALL Historical Significance -Local Bridges, 3/05/87. Internal CALTRANS data. Provided by John W. Snyder, Chief Architectural Historian, CALTRANS, Sacramento. Copy on file, Basin Research Associates, San Leandro.

Note: Charles Hall Page & Associates (1977a) includes a list of properties in the A Street Hayward project.

	* Brown and a series
	State place and
	27 20 20 20 20 20 20 20 20 20 20 20 20 20
•	
	Marinet and
	4 2010 1010 1010 1010 1010 1010 1010 101
·	***

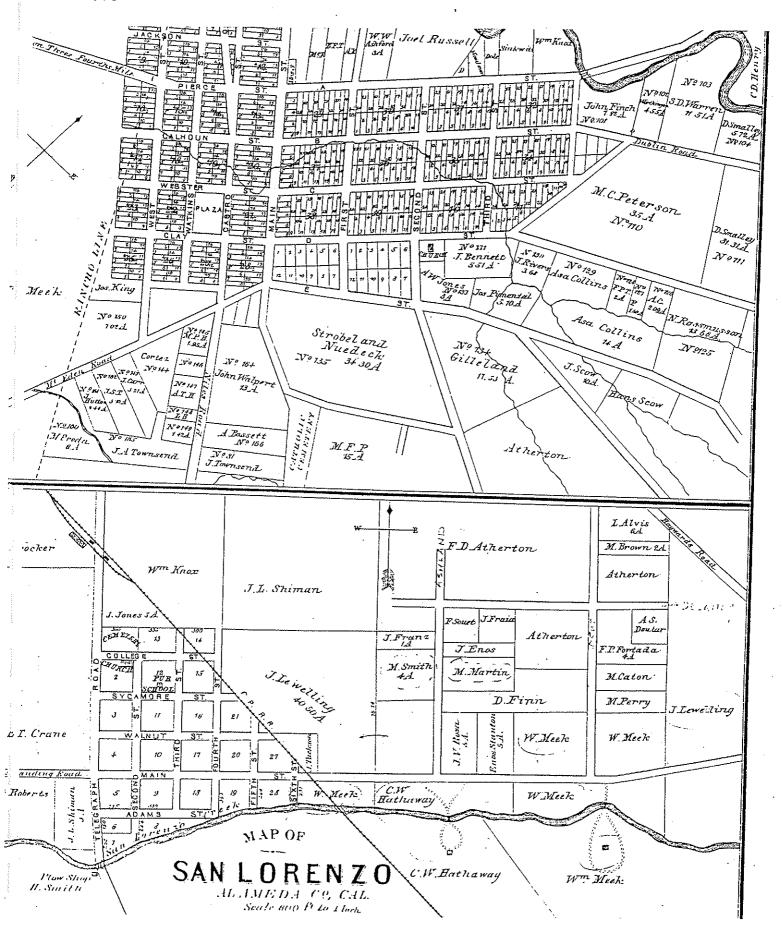
HISTORICAL MAPS

V

•

•

,



* Appeter character
SECTION OF THE
•
900
\$ : : : : :
200
** **
Consultation for any of the constraints



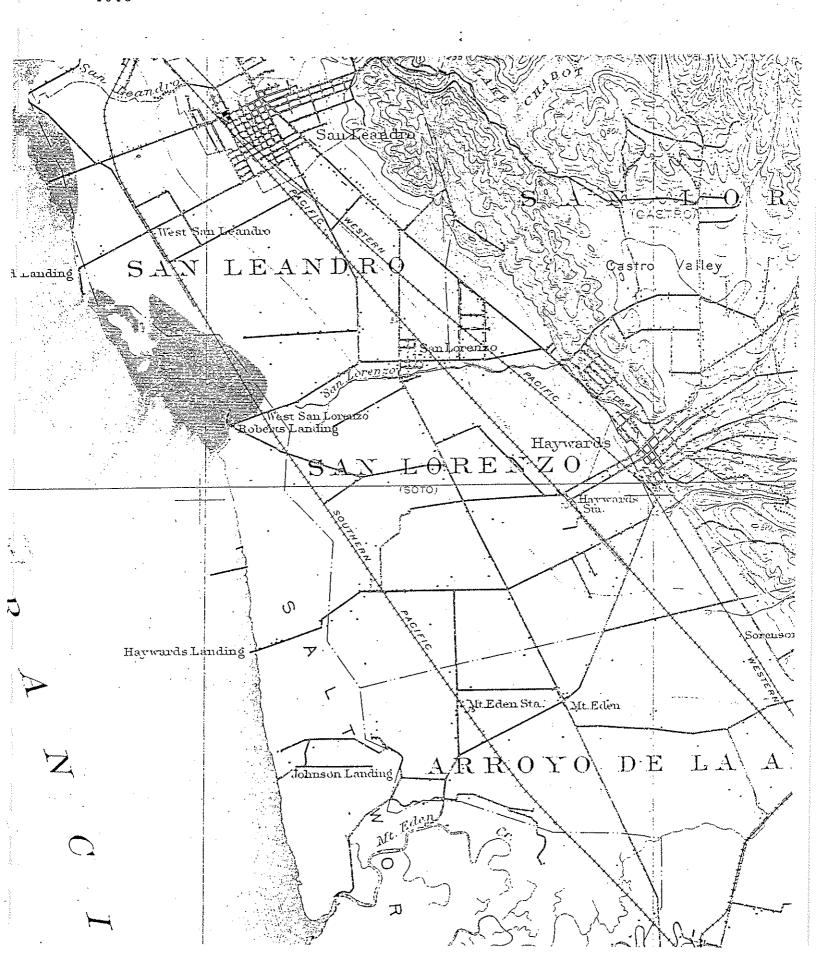
	Ŷ
	J
	10 1100 1100 11100
	Whytoto control of
•	
	Mon or second
	\$
	Towns to Co.



	· environment
	non-sector envelope
	61/200.5555.acs
	X
	description and according
	Syrvagastrost
·	
	:
	· ·
	*** *** *** *** *** *** *** *** *** **
,	Section of the sectio
	State of the state
	i i i i i i i i i i i i i i i i i i i



-	The state of the s
	Str-American vol.
	Berry C. C. Service Control of the
	Stream adapt
	*geometrance.com
	A process of the second
•	
,	Territoria en
	DATA ANTARA PARTIES A



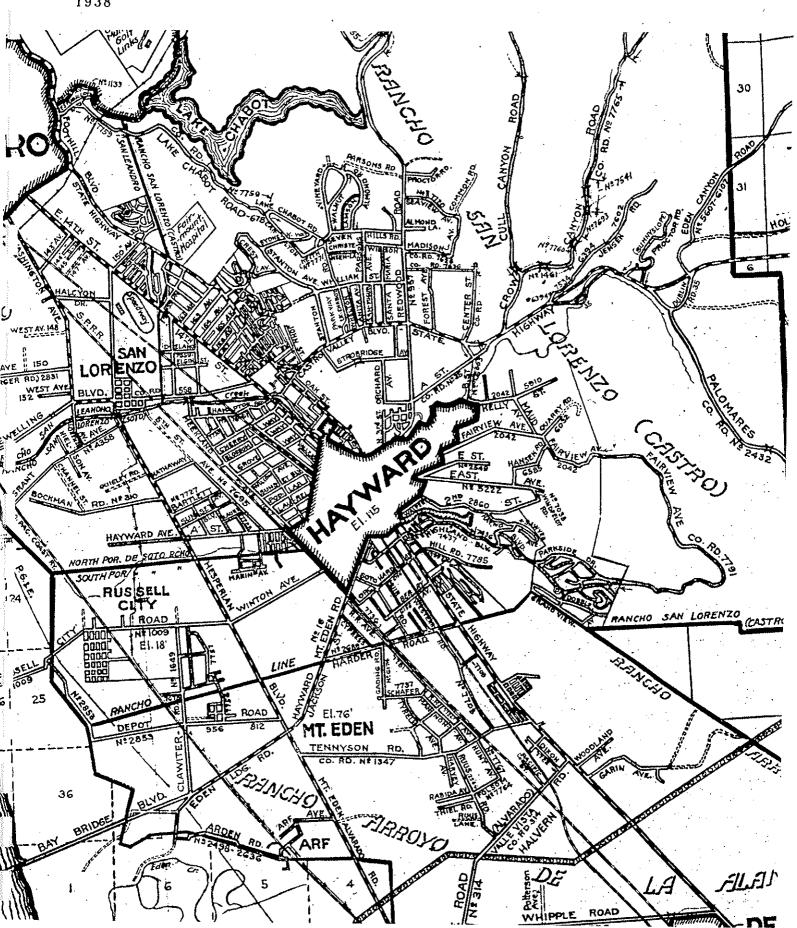
,					
		·			Tool principles
					Who a period
					Recommendation
	e				Winds to the Control of the Control
					Sections of the section
					Jan and the option
,					
					*
	,				
					April 10 Apr

HIGHWAYS ALAMEDA COUNTY, CALIFORNIA
Alameda County Roads outside of incorporated Cities
Geo. A. Posey, County Surveyor

Feb. 1933 Clara Born LORENZO (CASTRO) иченой

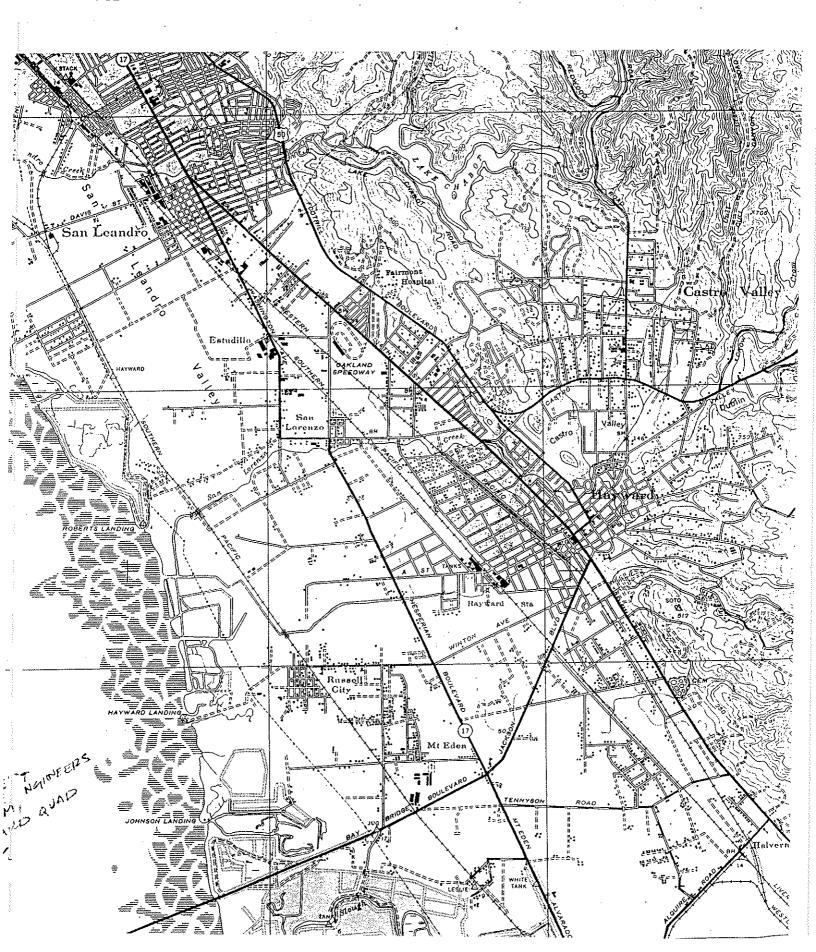
-, ,

ROADS AND HIGHWAYS IN ALAMEDA COUNTY AND VICINITY Compiled by Burnett Hamilton, County Surveyor 1938



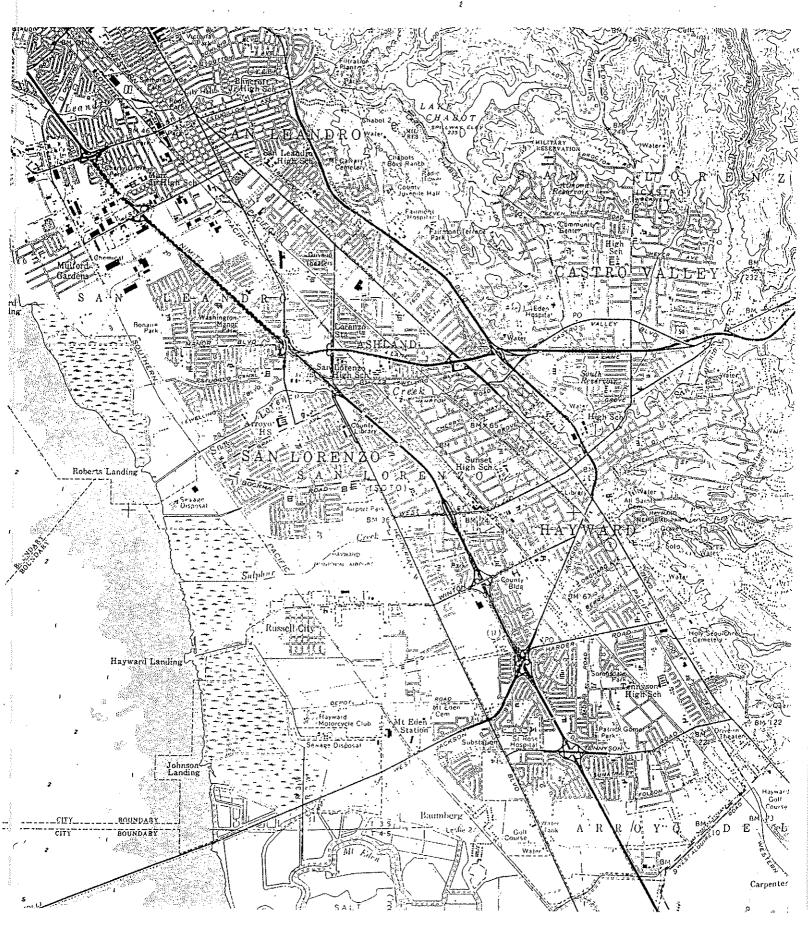
۵ . • , 

WAR DEPARTMENT, CORPS OF ENGINEERS, U.S. ARMY Hayward Quadrangle 1942



	Paragraphic residence
	tech techniq
	e e e e e e e e e e e e e e e e e e e
•	Books of all all adapting
	627 47 15 15 15 15 15 15 15 15 15 15 15 15 15
	Magazza e california
	er e
	Account of all cold
	4000 000 000 0000
	Marcalla areas
	: : :
	The company of the control of the co
	enterdicalization actions

STATE OF CALIFORNIA, DEPARTMENT OF WATER RESOURCES Hayward Quadrangle 1959



		·	
			Sections
			de un who have go
	· ·		Acceptance of the control of the con
			Amortiva et circu
			approximation
			Common Adv. Agg
			and the section of
			Addition returned
			VoorzentAdij
			Africani
`	•		
			ent tonenada.
			ver excellent
			Transidation .
			Silve Constitution of the